
COMPREHENSIVE PLAN 2020

CITY OF MONTGOMERY



This Comprehensive Plan represents a snapshot of our community that was taken throughout 2019. It will serve as a guide for the City of Montgomery's governing body as we prioritize our efforts moving into the future. With the arrival of 2020 and COVID-19, we were reminded that the present and our future—can change rapidly. None of us can predict the future, but we can make the decision each day to make tomorrow's world a better place. For us, that starts right here at home in our community. Ensuring that City residents have convenient access to high quality goods and services is a fundamental goal of any city government. Accomplishing that goal requires a dedicated effort and a lasting vision. The adoption of this Comprehensive Plan marks our commitment to that vision, and our commitment to ensuring the ideas and goals expressed in this Plan are pursued with determination and dedication. It is also our commitment to continue to refine and improve this Plan as Montgomery continues to grow, and as we learn more about our Community. The information in this Comprehensive Plan will be updated as new data becomes available and as we, as a Community, better articulate our shared vision for the future. Ensuring that everyone has a place and a voice in our City is a responsibility we all share, and fostering an environment of inclusion and friendship requires each of us to extend our hand to one another. This Comprehensive Plan is not the culmination of a process, but the beginning of a dialogue that will improve the lives of City residents for generations to come.

Sincerely,



Sara Countryman
Mayor, City of Montgomery

The City would like to acknowledge TAMU's Texas SeaGrant, and Texas Target Communities programs, City residents and business owners who participated in the community meetings, City staff, the City Council, the Planning & Zoning Commission, and the Montgomery Economic Development Corporation for contributing to this effort.

TABLE OF CONTENTS

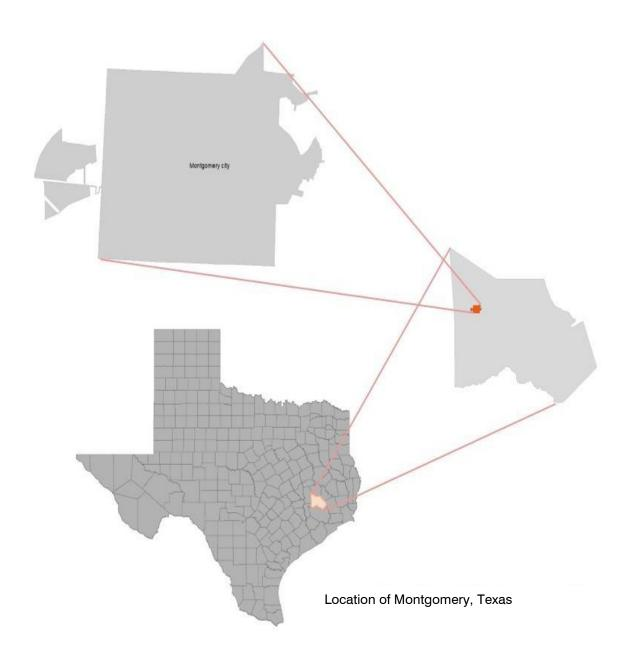
Introduction	5
Chapter 1 History & Demographics	6
Chapter 2 The Planning Process	21
Chapter 3 Land Use Planning	30
Chapter 4 Housing	47
Chapter 5 Transportation	56
CHAPTER 6 ECONOMIC DEVELOPMENT	67
Chapter 7 Community Facilities	76
Chapter 8 Goals and Actions	91

^{*}A Funding Guide contains information regarding available funding opportunities through various grant and loan programs at the state and federal level to implement various goals found in the Comprehensive Plan. This companion document to the Comprehensive Plan is available for download is on the City's website at www.montgomerytexas.com

INTRODUCTION

Texas Sea Grant developed this comprehensive planning document in partnership with the Community Resiliency Collaborative and the City of Montgomery, Texas.

This collaboration began in the spring of 2019 and was completed in the summer of 2020. The purpose of this collaboration is to assess current community conditions, develop goals and objectives that improve the overall community and the quality of life of its residents, and serve as a guide for creating implementation strategies. The planning process relied heavily on public participation through a series of five community meetings to develop the goals and vision that will guide future development & growth.



CHAPTER 1 HISTORY & DEMOGRAPHICS

The City of Montgomery is one of the oldest towns in Texas and is the Birthplace of the Lone Star Flag.

Montgomery was established in July 1837 and has seen many ups and downs. From the 1950s to the 1980s, the city experienced an industrial shift from serving as a trading center for west Montgomery County to a bedroom community. This shift has led to stability in real estate and the establishment of a robust service industry. The City of Montgomery is experiencing rapid growth that is bringing more people, traffic, new development, and investment into the community.


Montgomery County (which was named after the city) borders Harris County to the south, San Jacinto County to the north and east, and Grimes County to the west. The City of Montgomery measures 4.6 square miles in total area and is part of southeastern Texas near the highly urbanized cities, namely: Houston, Conroe, and The Woodlands. (HMAP, 2017). Montgomery is 27 miles northwest of The Woodlands, 56 miles northwest of downtown Houston, and 104 miles away from the Gulf Coast. The close proximity to these sites and landmarks plays a crucial role in shaping the economy of Montgomery. The tourism and hospitality sectors make up a significant portion of the economy due to the attraction of visitors to the downtown region of the city due to its location along State Highway 105. These sectors have seen 103 jobs added to the community from 2005 to 2015. The unemployment and poverty rates in Montgomery are considerably lower compared to the county, state, and national averages. This might change because of the current COVID-19 epidemic.

Since the birth of the city, it has seen oscillations in population. The population was estimated to be 997 in 2017 (U.S. Census Bureau, 2017a), and this growth is projected to continue into 2050. This projected growth emphasizes the need to address key issues the city could face in the upcoming years. Currently, the city is connected only by roadways and lacks public transit options. The city will likely benefit by making provisions and investment for accommodating public transit (e.g., busways, trams) as well as other modes of transportation such as pedestrian and bicycle pathways.

As alluded to earlier, the real strength of Montgomery lies in its historic downtown, additionally, the small-town feel, and the number of public schools that are within its city limits is seen as attractive. The parks located near the downtown are used by the locals and tourists alike as they enjoy festivals, admiring historic landmarks/monuments, walking, playing, and jogging. These are characteristics that are treasured by the people who call Montgomery home. As the community continues to grow, it will need to have a plan to protect its history, and small-town feel as it welcomes in a growing number of families calling Montgomery home.



HISTORY



In 1825 Stephen F. Austin obtained a contract by the Mexican government for permission to introduce five hundred families into the area of the Mexican State of Coahuila and Texas; the West Fork San Jacinto River became the eastern boundary for Austin's colony (Searle, 2012). By 1830, Stephen F. Austin granted land to about sixteen early settlers, many of whom received portions of property makes up present-day western Montgomery County (Searle, 2012).

Many settled between the West Fork San Jacinto River and the Lake Creek stream; the area would be known as the "Lake Creek Settlement" (Searle, 2012). One settler, William W. Shepperd, moved to Stephen F. Austin's colony then purchased 200 acres (Searle, 2012). By 1835, Shepperd had built a store "The Store of W.W. Shepperd on Lake Creek," which, besides being one of the first stores in the area, became a common meeting place for the Lake Creek Settlement (Searle, 2012). Thus, we see Montgomery charted as new settlers purchased land and established stores or homesteads.

The Lake Creek Settlement was still within Washington County when W.W. Shepperd founded the City of Montgomery in July 1837 at the site of his store (Searle, 2012). Working alongside Major John Wyatt Moody, the First Auditor of the Republic of Texas, Shepperd advertised in a local newspaper the organization of a new county, the proposition of establishing Montgomery as the county seat, along with the sale of lots in Montgomery City (Searle, 2012). By December 1837, less than 6 months after the birth of the City of Montgomery, President of the Republic of Texas, Sam Houston, signed the act creating Montgomery County (Searle, 2012). Upon the county's creation, the City of Montgomery was made the first county seat of Montgomery County. It became a center point for the arrival of new immigrants from the Old South (Long, 2010). It was only in 1848 when the City of Montgomery was incorporated and given legal recognition by the State of Texas (Searle, 2012).

It is unclear where the origin of the name, "Montgomery," came from. Andrew J. Montgomery is given as the reason behind the name since he had established a trading post only a few miles west of Montgomery in early 1823. So, it is plausible that because of his local influence, the area was named after him (Montgomery, 2010). However, there is speculation suggesting the name was inspired by Montgomery County, Alabama, which was named after Lemuel P. Montgomery, Sam Houston's mentor commanding officer in the Battle of Horseshoe Bend in 1814 (Searle, 2012). This explanation would prove most probable considering J.W. Moody knew Houston well and would have the leverage to persuade Houston, to name the new county after Houston's mentor; furthermore, J.W. Moody was previously a County Clerk within the Montgomery County, AL (Searle, 2012).



In the 1850s, development in Montgomery took off with the construction of churches, a private school, a courthouse, and Masonic lodge. But, the yellow fever epidemic, in 1850 and 1863, and caused the population to decrease (Montgomery, 2010). Still Montgomery was able to establish a newspaper and telegraph line with a trading center providing mostly lumber and cotton (Montgomery, 2010). Surrounding the City of Montgomery, Montgomery County experienced rapid population growth since abundant land was sought after (Long, 2010). When Montgomery County was established, its residents were mainly subsistence farmers, but by the 1860s, many white families owned slaves, which caused a reliance on an agrarian economy (Long, 2010). Following the abolition of slavery, by the passage of the 13th amendment in December 1865, Montgomery County experienced significant economic loss since slaves accounted for half of the taxable property, and property values declined (Long, 2010).

With the decrease in economic power within the county, the City of Montgomery also experienced a simultaneous dampening in economic power (Montgomery, 2010). By the 1880s, railroad tracks, and infrastructure developed in the county, thanks to companies such as the Great Northern Railroad and the Houston & Texas Central Railroad, which resulted in people traveling and settling an increase in population, and development of new towns outwards. However, once railroad tracks were constructed, a new town, Conroe, was established and challenged the City of Montgomery on becoming the new county seat. In 1890 the county seat was officially moved to Conroe and remains the county seat today. This caused Montgomery to experience decreased from 1,000 to 600 within two years (Long, 2010). Despite the population loss, businesses such as cotton gins and sawmills were still thriving (Montgomery, 2010). By 1925, the population had declined to 350 people. After the 1950s, Montgomery had been the market and trading center for west Montgomery County and gained an economic foundation based on real estate, ranching, and oil production by the 1980s (Montgomery, 2010).

Recently, Montgomery is showing population growth since 2010 and is expected to continue growing. Montgomery had a population of about 621 in 2010, and by 2017 the population had grown to 997, indicating a growth rate of about 60% (U.S. Census Bureau, 2017a). Assuming population projections are correct, Montgomery's population will continue to grow in the next 50 years.

Today, Montgomery strives to preserve and improve its Historic Downtown District by developing a master plan (Rogers, 2018). Working alongside Texas A&M University's Community Resilience Collaborative team, the goal of the master plan is to create a walkable, safe, and welcoming area along Hwy 105 and throughout the historic downtown area (Rogers, 2018). The redevelopment may encourage and attract even more visitors from neighboring cities and enhance the experience of community events that already occur in downtown Montgomery. The town hosts a variety of festivals and events throughout the year. In December, residents get to enjoy breakfast with Santa Claus and view a Christmas parade (Schafler, 2018). In May, the annual antique festival kicks off in Montgomery's Historic District, where local vendors display and sell their antiques (Schafler, 2018). In September, Montgomery hosts a Wine and Music Festival where locals and visitors may enjoy a variety of wine and food while listening to live music (Schafler, 2018).

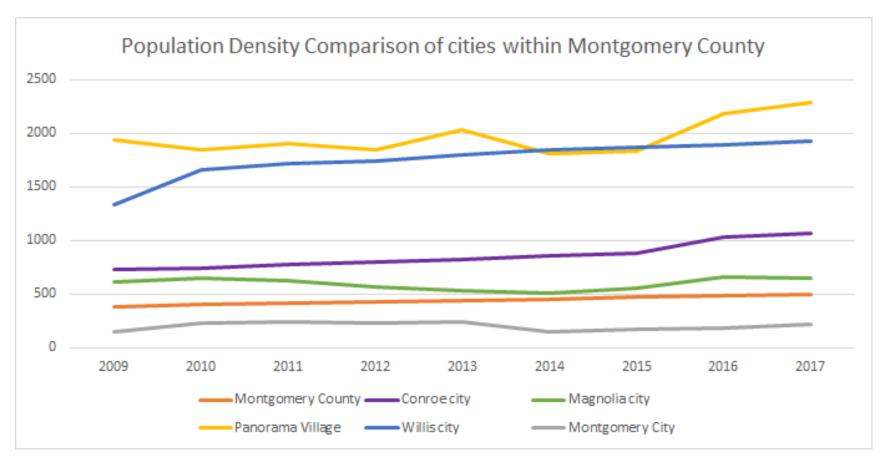


POPULATION DENSITY

As of 2017, the population density of the City of Montgomery was 221 people per square mile, indicating that the city has agronomic characteristics. In general, the population density of Montgomery City has increased by 47.9% from 149 in 2009 to 221 in 2017. However, the growth rate of the population varied during this time (U.S. Census Bureau, 2017a). The city's population density has continuously increased by 238 people per square mile until the year 2013, but experienced a significant decline in the growth rate to 639 in 2014 (U.S. Census Bureau, 2017a). After 2014, the population density started to increase with an annual growth rate of 32.9% and reached 221 people per square mile in 2017 (U.S. Census Bureau, 2017a).

By comparing Montgomery's population density to the county and other cities within the county, the city exhibits a significantly lower population density. The highest population density within Montgomery County is in Conroe, which is the county seat of Montgomery County and a principal city within the Houston–The Woodlands-Sugar Land metropolitan area. Magnolia has an urban area similar to Montgomery, but the population density of Magnolia is nearly three times that of Montgomery (U.S. Census Bureau, 2017c).

Figure 1.1 Comparison of Population Density Historical Change among Cities in Montgomery County, TX 2009-2017



Source: U.S. Census Bureau, Table B01003, 2009, 2010b, 2011, 2012, 2013, 2014, 2015, 2016, 2017c

POPULATION GROWTH

Montgomery has seen many fluctuations in the size of its population since the 1880s. According to the U.S. Census Bureau, the population in 1880 was 414, and declined to 216 by the year 1970, after consecutive nine decades of decline (IPUMS, 2019). The growth then speeds up with the arrival of the baby boom era in the 1970s, from 216 in 1970 to 621 by 2010 (IPUMS, 2019). According to the U.S. Census Bureau, 2017a, the population in the city has reached over 997, adding 376 people to its population from 2010, which is a 60.55% increase in population.

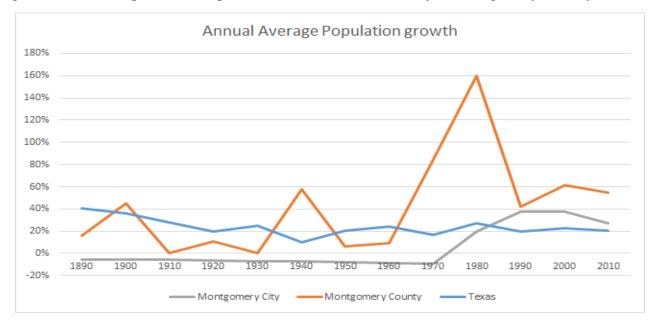


Figure 1.2 The Comparison of Population Growth Rate for the City of Montgomery, County and State.

Source: IPUMS National Historical Geographic Information System 1830 -2010 Total population.

In 2010, 2015, 2016, and 2017, the city's population shows a very high growth rate shown in table below. The population growth rate has almost reached 50% in the year 2010. Despite the anomaly in 2014 likely attributable to census estimates being revised, the City of Montgomery is expected to follow the growth patterns of Montgomery County and the State of Texas and realize steady growth.

Figure 1.3 Historical Population Growth Rate of the City of Montgomery, Montgomery County, and Texas 1980-2010

Year	City Population	County Population	State Population	City Growth Rate	County Growth Rate	State Growth Rate
2009	674	411,726	23,819,042	-	-	-
2010	1,010	427,717	24,311,891	49.85%	3.88%	2.07%
2011	1,086	443,622	24,774,187	7.52%	3.72%	1.90%
2012	1,045	458,339	25,208,897	-3.78%	3.32%	1.75%
2013	1,073	472,162	25,639,373	2.68%	3.02%	1.71%
2014	639	487,028	26,092,033	-40.45%	3.15%	1.77%
2015	750	502,586	26,538,614	17.37%	3.19%	1.71%
2016	841	518,849	26,956,435	12.13%	3.24%	1.57%
2017	997	535,187	27,419,612	18.55%	3.15%	1.72%

Source: U.S. Census Bureau, Table B01003, 2009, 2010b, 2011, 2012, 2013, 2014, 2015, 2016, 2017a

AGE DISTRIBUTION

The youth population under the age of 20 years makes up a significant portion of the total population, indicating that the community is growing. Out of the total population in 2017, 23% of the population was in the age group of 40 to 59 years, and 17% of the population was in the age group of 20 to 39 years (U.S. Census Bureau, 2017d). 16.45% of the population in the city is 60 years and over (U.S. Census Bureau, 2017d). When comparing the city with the county, the city has a larger percentage of the population under 19 years of age. (U.S. Census Bureau, 2017d).

RACE DISTRIBUTION

The "white alone" race classification has dominated the population of Montgomery for most of its existence. According to Figure 1.4, the largest racial group in 2017 was White. In 2017, the population breaks down as 82% whites, with African Americans being the second largest group at 10%. (U.S. Census Bureau, 2017e). The overall share of other racial groups was relatively small. The "white alone" population in Montgomery continues to grow at a high rate. From 2000 to 2017, the white population has consistently increased year over year by 181.10% from 291 to 898. In contrast, the African American population had decreased from 2000 (183) to 2017 (99), with a growth rate of -45.9% (U.S. Census Bureau, 2017e). On the other hand, "some other race" and "two or more races" have been showing rapid growth. Both groups have increased dramatically by 300% and 1466.67% from 2000 to 2017 (U.S. Census Bureau, 2017e). Despite this high percentage growth, these groups make up a tiny percentage of the total population.

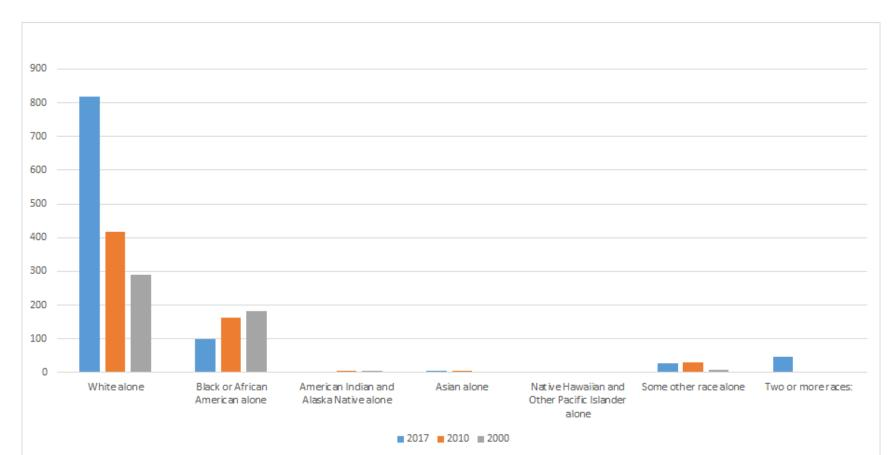


Figure 1.4 Race Distribution in the City of Montgomery, TX for 2000, 2010 and 2017

Source: U.S. Census Bureau, Table QT-P3 2000a, 2010a, and Table B02001, 2017e.

PROJECTIONS

As a part of the Greater Houston Area, the City of Montgomery is expected to follow the trends of rapid growth in the region. The Texas Water Development Board has published population projections that provide a data point for the City when estimating population growth projections.

HGAC (Houston-Galveston Area Council) and the Texas State Water Plan estimated the 2010 population of the City of Montgomery to be 621 people. Figure 1.5 shows the predicted changes to the population from 2020 to 2070. The 2016 Texas State Water Plan forecasted that there would be 2,676 people in the city by the year 2020 (Texas Water Development Board, 2017a). While the forecast for 2020 might have overestimated the growth, the city is continuing to grow quickly. Furthermore, by the year 2070, the total is projected to continue to grow in population to 10,565 (Texas Water Development Board, 2017a).

The projections of population growth for the City of Montgomery are smaller than the county's predicted population growth. According to the Texas Water Development Board, whose past population projects for our region have overestimated growth rates, the 2020 population shows an incredible increase of 330.92%, and by 2030 an increase of 86.29%. This growth will require investment not only from the city but also from private investors to develop the infrastructure that would be required to support this growth (Texas Water Development Board, 2017a). The TWDB is projecting stable annual growth at the range of 15-25% from 2040s to the 2070s (Texas Water Development Board, 2017a). The population growth comparison between the city and the county can be seen in Figure 1.5.

Figure 1.5 Population Projections, Montgomery City and County, Texas, 2020-2070

Year	Montgomery City	Percent Change	Montgomery County	Percent Change
2010	621	-	459,185	-
2020	2,676	330.92%	627,917	36.75%
2030	4,985	86.29%	811,252	29.20%
2040	6,185	24.07%	1,019,278	25.64%
2050	7,393	19.53%	1,267,916	24.39%
2060	8,625	16.66%	1,576,135	24.31%
2070	10,565	22.49%	1,946,063	23.47%

Source: Texas Water Development Board, Texas State Water Plan, 2017a and 2017b

EDUCATION

According to the U.S. Census Bureau, 2017, 33.89% of the population had some college or an associate's degrees, which also makes up the majority of Montgomery residents (U.S. Census Bureau, 2017b). Around 31.23% of the population graduated from high school in 2017. About 25% of the total population in the City of Montgomery have received their bachelor's or higher degrees, which is more than double the ratio of the population that has "less than a high school graduate" (9.47 %). This indicates the city has excellent labor resources for future developments (U.S. Census Bureau, 2017b).

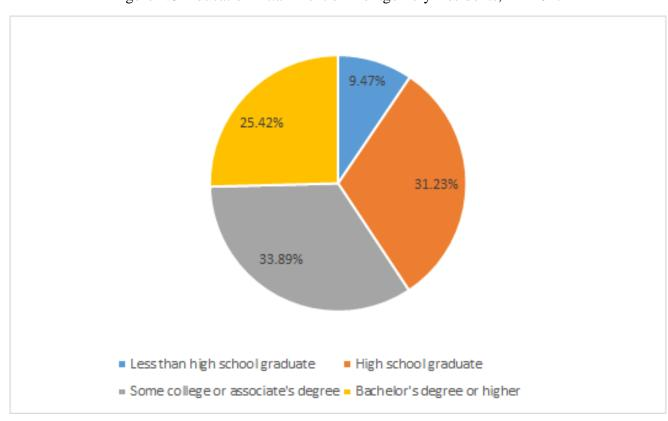


Figure 1.6 Education Attainment of Montgomery Residents, TX 2017

Source: U.S. Census Bureau, Table S1501, 2017b

More than 160 people at least have a college or associate's degree in the city, which is 29.24% of all population (U.S. Census Bureau, 2017b). The millennial population, born between 1981 and 1996, have a higher education educational attainment when compared to other age groups according to the 2017 census data. The number of people with a bachelor's degree was slightly less than that of a high school graduate, which was 153 (25.43%) and 162 (26.91%) respectively, and only 29 (4.82%) of millenials did not graduate from high school (U.S. Census Bureau, 2017b).

By comparing the education attainment data of the city with Montgomery County and the state of Texas, the proportion of people who have not graduated from high school in Montgomery (4.82%) is much smaller than that in the county (12.4%), which is about 8 percent less (U.S. Census Bureau, 2017b). However, the proportion of people with a bachelor's degree or above in the city (26.91%) is 8.27% lower than the average ratio of the county (33.7%). This means the city has a small educational gap compared to the county (U.S. Census Bureau, 2017b).

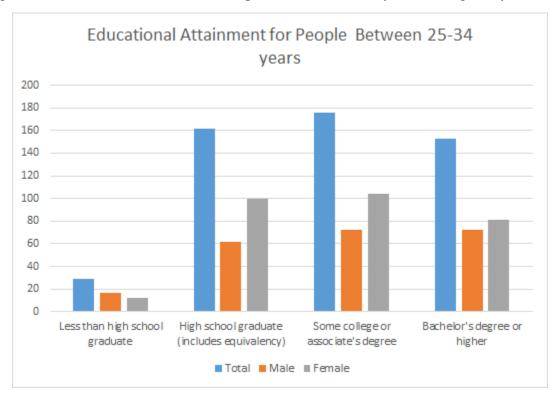


Figure 1.7 Education Attainment of People between 25 to 34 years, Montgomery, TX 2017

Source: U.S. Census Bureau, Table S1501, 2017b

From 2010 to 2017, there was a larger population in the city with higher education shown in Figure 1.7. The fastest growing population is those with a bachelor degree or above, followed by those with some college or an associate's degrees. The number of people who did not graduate from high school has decreased drastically. This figure was 45 (33.30%) in 2010, and it was reduced by 36.7% in the past 7 years which shows the improvement in the education sector for the city (U.S. Census Bureau, 2017b).

REFERENCES

City of Montgomery. (2019a). Montgomery Texas. Retrieved from http://www.montgomerytexas.gov/

Long, C. (2010). Montgomery County. Texas State Historical Association. Retrieved from https://tshaonline.org/handbook/online/articles/hcm17

Montgomery, R. (2010). Montgomery, TX. Texas State Historical Association. Retrieved from https://tshaonline.org/handbook/online/articles/hlm82

Rogers, J. (2018). City of Montgomery seeks to create master plan for historic downtown district. Community Impact Newspaper. Retrieved from https://communityimpact.com/houston/conroe-montgomery/city-county/2018/08/22/city-of-montgomery-seeks-to-create-master-plan-for-historic-downtown-district/

Schafler, K. (2018). Conroe and Montgomery community calendar 2018. Community Impact Newspaper. Retrieved from https://communityimpact.com/guides/houston/conroe-montgomery/features/community-events/2018/01/24/conroe-montgomery-community-calendar-2018/

Searle, K.K. (2012). The Early History of Montgomery, Texas. University of North Texas Libraries - The Portal to Texas. Retrieved from https://texashistory.unt.edu/ark:/67531/metapth404286/

IPUMS USA. (2019). Version 9.0 [1830 -2010 Total population]. Minneapolis, MN: IPUMS, Retrieved from: https://doi.org/10.18128/D010.V9.0

Texas Water Development Board. (2017a). Texas State Water Plan: Montgomery city, Retrieved from https://2017.texasstatewaterplan.org/city/Montgomery

Texas Water Development Board. (2017b). Texas State Water Plan: Montgomery County, Retrieved from https://2017.texasstatewaterplan.org/county/Montgomery

Texas Water Development Board. (2017c). Texas State Water Plan: Texas, Retrieved from https://2017.texasstatewaterplan.org/statewide?

U.S. Census Bureau. (2000a). Table QT-P3: Race and Hispanic or Latino Origin. 2000 Census Summary File 1. Washington, DC. Retrieved from https://factfinder.census.gov/bkmk/table/1.0/en/DEC/00 SF1/QTP3/1600000US4849128

U.S. Census Bureau. (2010a). Table QT-P3: Race and Hispanic or Latino Origin. 2010 Census Summary File 1. Washington, DC. Retrieved from https://factfinder.census.gov/bkmk/table/1.0/en/DEC/10 SF1/QTP3/1600000US4849128

- U.S. Census Bureau. (2010c). Table S1501: Educational attainment: Montgomery TX, Texas, and United States. 2006-2010 American Community Survey 5-Year Estimates. Washington, DC. Retrieved from https://factfinder.census.gov/bkmk/table/1.0/en/ACS/10 5YR/S1501/050000US48339
- U.S. Census Bureau. (2017a). Table B01003: Total population: Montgomery TX, Texas, and United States. 2013-2017 American Community Survey 5-Year Estimates. Washington, DC. Retrieved from https://factfinder.census.gov/bkmk/table/1.0/en/ACS/09_5YR/B01003/0100000US|0400000US48|1600000US4849128
- U.S. Census Bureau. (2017b). Table S1501: Educational attainment: Montgomery TX, Texas, and United States. 2013-2017 American Community Survey 5-Year Estimates. Washington, DC. Retrieved from https://factfinder.census.gov/bkmk/table/1.0/en/ACS/10 5YR/S1501/0500000US48339
- U.S. Census Bureau. (2017c). Table B01003: Total population: Montgomery, Texas, Conroe city, Texas, Magnolia city, Texas, Panorama Village city, Texas, Willis city, Texas and Montgomery county, Texas. 2013-2017 American Community Survey 5-Year Estimates. Washington, DC. Retrieved from <a href="https://factfinder.census.gov/bkmk/table/1.0/en/ACS/17_5YR/B01003/040000US48|0500000US48339|1600000US4816432|1600000US4846056|1600000US489128|1600000US4855008|1600000US4879408|
- U.S. Census Bureau. (2017d). Table S0101: Age and Sex: Montgomery city, Montgomery County, and Texas. 2013-2017 American Community Survey 5-Year Estimates. Washington, DC. Retrieved from https://factfinder.census.gov/bkmk/table/1.0/en/ACS/17 5YR/S0101/040000US48|0500000US48339|1600000US4849128
- U.S. Census Bureau. (2017e). Table B02001: Race: Montgomery County, Texas. 2013-2017 American Community Survey 5-Year Estimates. Washington, DC.
- Retrieved from https://factfinder.census.gov/bkmk/table/1.0/en/ACS/17 5YR/B02001/1600000US4849128
- U.S. Census Bureau. (2017f). Table S1701: Poverty status in the past 12 months: Montgomery City, Texas. 2013-2017 American Community Survey 5-Year Estimates. Washington, DC. Retrieved from https://factfinder.census.gov/bkmk/table/1.0/en/ACS/17_5YR/S1701/1600000US4849128
- U.S. Census Bureau. (2017g). Table S1901: Income status in the past 12 months: Montgomery City, Texas. 2013-2017 American Community Survey 5-Year Estimates. Washington, DC. Retrieved from https://factfinder.census.gov/bkmk/table/1.0/en/ACS/17 5YR/S1901/1600000US4849128
- U.S. Census Bureau. (2017h). Table B19325: Sex by Work Experience in the past 12 months by income in the past 12 months. 2013-2017 American Community Survey 5-Year Estimates. Washington, DC. Retrieved from:

This page intentionally left blank.

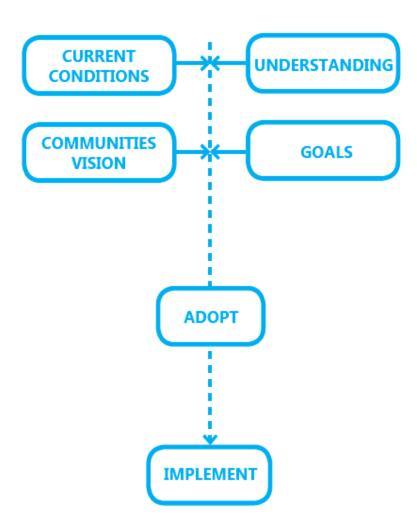


CHAPTER 2 THE PLANNING PROCESS

Planning for the future of any community is essential for responsible growth. This counts double for smaller communities that are seeing a boom in development. It is easy for these smaller communities to get overwhelmed by developers who can lead to loss of character and disconnected urban landscape. New development can often be at odds with the preservation of an historic and small-town feel, two things that the community would like to keep. This comprehensive plan will provide a vision of growth that will allow Montgomery to provide economic opportunities and stay true to its small-town feel.

The comprehensive plan should be used as the recipe book for the city's leaders and decision-makers. The plan expresses Montgomery citizens' vision for the future and how the city will continue to provide a livable, resilient community for all residents. This plan is not a regulatory document; it is, however, meant to be used to guide city development decisions. The Planning & Zoning Commission and City Council will be able to look to this document to consider this plan before adopting or approving local laws, ordinances, or regulations. The comprehensive plan is based on guiding principles that were created through citizen input that influenced the actions recommended in this plan. This plan is strategic, addressing specific issues to guide Montgomery in growing sustainably by focusing in on issues including land use and urban design, downtown development, transportation, housing, and resiliency. The successful implementation of the plan will take the combined effort of city leaders, area businesses, community leaders, residents, and investors.

PLANNING PROCESS DIAGRAM




PARTICIPATORY PLANNING & GUIDING PRINCIPLES



Because comprehensive planning is intended to capture the vision of a community, it must be a participatory process. Participatory planning is the foundation of any community planning process. These plans impact every member of the community, and therefore it is crucial to involve the whole community at every stage. This participation ensures that residents are not only informed and understand the plan but also influence actions that will shape the future of their city. The freedom of having public participation allows the community to identify and express needs and desires in an open forum. To be able to capture the community's vision, we must rely on an open inclusionary planning process. As part of the efforts to be more inclusionary, many different avenues were explored to get the word out. The local media, newspaper, flyers sent out in water bills to announce each public meeting, and the city's social media accounts (i.e., Facebook). In addition to the five public meetings below, information from the community was provided to the City through the City Council. This information was incorporated into the Comprehensive Plan and presented to City Council for review and adoption.

KICK-OFF MEETING

The first step was to collect data for the State of Community Report (SOC). The SOC report gathers data from a wide variety of sources to identify current conditions, trends, and patterns. It includes an assessment of population characteristics, economic conditions, land use, transportation, housing conditions, community facilities, and environmental conditions. This was presented to the community at the first meeting held at City Hall on March 28, 2019. The purpose of this meeting was not only to present the SOC but to introduce the planning team to the community, explain the planning process, and to let the community know that this is a safe place to express their hopes and dreams for the city. Community members reviewed and verified the SOC as a fact base for the plan while also expressing concern that the SOC did not accurately represent the community because of the rapid growth and the



inaccuracies of the number of jobs in the city. This is an example of how the planning process combines local wisdom and technical knowledge of planning professionals. Additionally, the attendees participated in several activities. First was an exercise discussing the community's Wishlist for entertainment, safety, jobs, neighborhood, necessities, transportation, and housing. Attendees created a list of amenities they need and desire for the community. The community also completed a statement about what made them proud of living in Montgomery. Lastly, the community filled out a survey answering questions about how they viewed their community they called home and what they would like to see discussed in the next meetings.

Because this was a meeting that was open to the public, the team was able to gain a lot of information about Montgomery and what the community desired. Participants included business owners, citizens, government officials, and those with a desire to see their community improved.

ASSETS MEETING

On June 4, 2019, the city held its second community meeting to identify the community's strengths and assets that the community can build on. Also, the community was able to ask questions about

improving or changing things about their community. The assets were broken into five topic areas that had been selected from the results from the first meeting. These topics were Planned growth, small-town feeling, transportation, economic development and downtown revitalization, and quality of life. The community was also invited to offer questions, considerations, and express needs related to these topic areas. This information laid the groundwork for the development of vision and guiding principles.



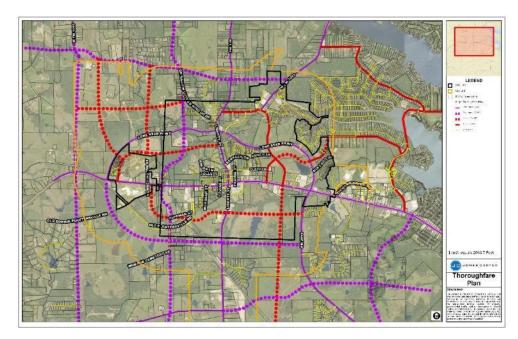


DOWNTOWN MONTGOMERY MEETING

Montgomery's Historic downtown is the cultural center of the city. There were two meetings, held at City Hall, on downtown and economic development. At the first meeting, held at 9:00AM on July 23, 2019, business owners in the downtown were invited to participate. The second meeting held on July 25, 2019 at 6:00PM, was opened to the public. Both meetings followed the same format, which included a Downtown visual preference survey, goals, needs, and problems with the downtown. During these meetings, many problems were repeatedly discussed, which included parking, lack of signage, and businesses closing early. The information and issues discussed during this meeting were presented to the LAND 311 class and were used to guide the design strategy and site designs for the city.

TRANSPORTATION PLANNING MEETING

On September 5, 2019, the city held a public meeting to discuss transportation issues and opportunities to understand the local wants and needs. During the meeting, the citizens located points of interest, service gaps, and dangerous intersections in the transportation network. High volumes of traffic on SH 105 and FM 149, school traffic, and weekend destination traffic present challenges and opportunities for the City to implement design features within the road network to improve safety and enhance user experience. City residents have expressed a desire for multi-modal transportation options such as sidewalks, trails, and cart paths. City Council and staff should actively plan to improve transportation conditions in the City as Montgomery develop grows.



SCENARIO AND SITE DESIGNS

On September 23, 2019, students from an undergraduate landscape architecture class visited the City of Montgomery and met with stakeholders from the City, Economic Development Corporation, and historic downtown merchants. They received a guided tour of the city and learned about areas of the community that needed help with site design. The students also took time to walk from historical areas of the community to the downtown to get a better idea of connectivity and improvements that could be made. The main goal of the Land 311 studio class was to create urban design strategies for the downtown area. The class decided to expand its scope to include health and active living, historic preservation, residential, and open spaces.

The students presented their final designs to the City in a public meeting on December 4, 2019.



GUIDING PRINCIPLES



Guiding principles reflect Montgomery residents and stakeholders needs and wantsssss for their community. Stating these values ensures that the recommendations and actions in this plan reflect and support residents' and stakeholders' desires for the future and assures that, if implemented, the plan will move the city towards these collective goals.

The following guiding principles were established through citizen and stakeholder input and an online visual survey that the citizens participated in. They are grouped into four topic areas: Planned Growth and Sustainable Development, Transportation, Economy & Downtown Revitalization, and Quality of Life.

Planned Growth and Sustainable Development

- Ensure quality new development that is balanced to provide a healthy community
- Develop walkable neighborhoods and commercial centers
- Protect and enhance existing neighborhoods create identity and a sense of pride in historic neighborhoods
- Provide clear direction on land use decisions
- Implement development standards to improve the quality of development
- Plan for additional residential growth
- Implement design standards to provide quality residential development
- Provide a range of housing types for people of all income levels from high-end to affordable

Transportation

- Improve safety throughout the city
- Create traffic calming and include pedestrian facilities
- Make streets safe and friendly for all modes of transportation (including golf carts)
- Parking

Economy & Downtown Revitalization

- Improve the Historic downtown's vitality
- Create and retain higher paying jobs (Primary Jobs)
- Promote more connections to the historic downtown

Quality of Life

- Have an excellent K-12 school system in Montgomery
- Maintain and connect existing parks, recreation facilities, and trails
- Recognize the quality of life, culture, diversity, and the friendly character of the city as crucial for future growth.

VISION

The City of Montgomery aims to be the home for families. We value our rich history as the birthplace of the Lone Star flag, small-town feel, and our numerous amenities. We want Montgomery to be a place for families to have opportunities to grow, live, work, play, and shop. We must look forward to emerging opportunities and challenges while honoring and strengthening our close-knit community, healthy environment, and history.

GOALS AND OBJECTIVES

From the results of the community meetings, residents identified plan themes and developed goals that aim to address their present needs and provide sustainable benefits for the future growth of the city. Each chapter has goals that correspond to its topic.

- Goal 3.1 Encourage a cohesive and diverse range of land uses across Montgomery
- Goal 3.2 Promote Development in the Downtown
- Goal 3.3 Improve Drainage
- Goal 4.1 Provide a safe and equitable city-wide transportation network for all users
- Goal 4.2 Promote alternative transportation modes
- Goal 5.1 Expand housing choices for all Montgomery residents
- Goal 5.2 Improve resilience of current and future housing stock
- Goal 6.1 Develop a resilient economy for residents of the city
- Goal 6.2 Support existing Economic Assets
- Goal 7.1 Provide equitable access to community services and facilities.
- Goal 7.2 Ensure public facilities are safe and efficient.
- Goal 7.3 Promote use community facilities as community gathering places for events and trainings
- Goal 7.4 Signage and Wayfinding

The following chapters describe topics that include:

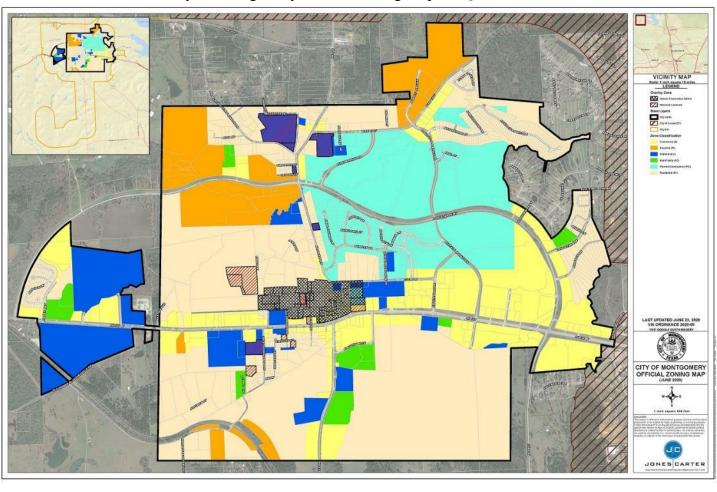
- Land Use Planning
- Housing
- Transportation
- **Economic Development**
- **Community Facilities**
- **Implementation and Funding Guide**



This page intentionally left blank.



CHAPTER 3 LAND USE PLANNING



City of Montgomery Official Zoning Map *Adopted June 2020

Legend:

 $\underline{\text{Tan}} = (R1)$ Single-Family Residential

<u>Green</u> = (R2) Multi-Family Residential

<u>Orange</u> = (ID) Industrial

 $\underline{\text{Yellow}} = (B) \text{ Commercial}$

<u>Cyan / Light Blue</u> = (PD) Buffalo Springs Planned Development

 $\underline{\text{Blue}} = (I) \text{ Institutional}$

INTRODUCTION

Land use planning involves the arrangement of land to ensure the compatibility of different land uses. The existing land use inventory, which classifies different types of land use activities, is an essential means of identifying current conditions and trends. Currently, the city follows the land use patterns that are covered in the zoning map. The City of Montgomery has divided land use into six different zoning districts. These districts include single-family residential (R1), multi-family residential (R2), commercial (B), industrial (ID), institutional (I), and planned development (PD). The city also has overlay zones for historical landmarks (HL) and historic preservation districts (HPD) to preserve the historic buildings in the downtown region.

CURRENT LAND USE

District R-1: Single-family residential district

Most of the area in the city has been zoned Single-family residential. This zone allows for Single-family dwellings, including structures that also provide housing to immediate relatives of the family (granny flats). It also allows for existing public buildings, parks, churches, and public amenities.

District R-2: Multi-family residential district

Multi-family developments only make up a small portion of the land use in the City of Montgomery. Currently, there are two senior care facilities, two apartment complexes, and one mobile home development. There are three vacant areas of land that are currently zoned for future Multi-family developments.

District B: Commercial district

The commercial district provides for a wide range of business uses within enclosed areas, as well as the other uses provided for in this category. The district allows for retail, restaurant, gas stations, and office spaces.

District ID: Industrial district

This zone can be used for industrial, manufacturing, and mechanical business.

District I: Institutional district

This district can be used for a wide array of uses that are related to public services and amenities. This includes city facilities, churches, schools, and parks.

District PD: Planned development district

This district makes up almost 1/5th of the land area within the city limits. This area provides significant design flexibility to encourage innovative and/or mixed-use developments within the city that would not otherwise be permitted in other zones. It is not intended for simple changes to the existing ordinance requirements that are established in the various zoning districts. The district allows for deviation from standard ordinance requirements as long as those deviations continue to meet the intent of this chapter. The district allows for an appropriate combination of uses, which may be planned, developed, or operated as integral land units, such as developments that incorporate various types of residential and nonresidential uses into the overall project.

Downtown

Montgomery city has a well preserved historic downtown region, which consists of buildings that were constructed in the 19th century (City of Montgomery, 2019b). The downtown region lies northeast of the intersection of SH105 (Eva Street) and FM 149 (Liberty Street). This area has mixed-use developments that mainly consist of restaurants, bars, churches, museums, coffee shops, and grocery stores. The presence of retail and commercial shops, along with the proximity to the Church of Christ and Living Savior Lutheran Church, makes the downtown region busy with lots of activities for the people. The downtown is the heart and cultural center of the city. It hosts multiple festivals and community gatherings.

AN OVERVIEW OF GENERAL LAND USE TYPES

Residential

The city of Montgomery has divided the residential district into two subsections, single-family residential (R-1) and multi-family residential (R-2). The single-family residential districts constitute the highest share of the area compared to the other zones in the city. They are primarily located in the western and southern regions of the city and along with some parts of the northeastern side on the boundary of the city limits. Multi-family residential zones are located on the extreme ends of the city on the east, west, and south sides, next to the commercial and institutional zones.

Commercial

According to the official zoning map for the city, most of the commercial / businesses are located along the sides of SH 105. In total, commercial uses make up about 20% of the land use in the city. There are some businesses scattered along FM 149 in the south and along W FM 1097 on the northeast side of the city

Industry

There is no subdivision in the zoning for the different types of industries in the city. They are classified in one broad type and zoned as industrial. The industrial zones are located on the outskirts of the city, away from



the city center. They are primarily located on the north and northwest of the city and along with some parts of the south-west region of Montgomery. Some of the industries found in Montgomery are farming & ranching and auto repair & restoration, primarily located along SH 105, and a storage facility along FM 1097.

Overlay

The city has adopted overlay zoning codes for Historic Landmark (HL) and Historic Preservation District (HPD) for preserving its downtown heritage buildings. This has helped develop the area by providing opportunities for mixed-use development such as retail shops, commercial businesses, and grocery stores to optimize the utilization of the downtown. There are specific standards established by the city to make the HPD a walkable mixed-use development, which is in line with the city's vision for a prosperous community living. The Historic Preservation Ordinance adopted by the City is a useful tool for the overall economic development of the City.

Community Input

With the information that we collected from the participants during the public meetings, we learned that the community was interested in possible development for the Planned development zone, increasing the number of housing options, improved flood control, and more connectivity. The community wants to have sidewalk connections to the downtown and parks.

DEVELOPMENT RECOMMENDATIONS

Vacant Lots

Promote infill! Not only around in and around the historic downtown, but throughout the city. Infill development encourages a more efficient investment in infrastructure because it encourages growth in designated growth areas where there is existing infrastructure. Promoting infill in the downtown is low hanging fruit for the community. It is a cultural center full of stores, restaurants, and gathering areas for people to gather and enjoy all the city has to offer. Increasing the amount of development in the downtown area requires striking a balance of protecting the historic downtown and at the same time allowing for change.

Mixed Use and Multi-Family Developments

Promote Mixed-use and Multi-family developments. The developments will not only help to increase the tax base but help to provide the density that supports business in the area. These developments need to have connections to the historic downtown and parks within the city.

Building Design Codes

Develop building design codes for the city. Having design codes in place makes sure that new development that not out of sync with existing development. This is very important when looking at new construction near and around the historic downtown. Promote a style that is appealing and stick with it! In the survey, the community favored the following style: a building with a brick facade with multiple layers.

An example of this being successful is the City of San Antonio. San Antonio created and enforced design codes for the exterior of the buildings that are located near The Alamo and other historical sites in the city. Having these regulations in place protects the significance of the historic downtown.

Prepare for Future Growth

The 5-year capital improvement plan should be updated to ensure funds are available for future infrastructure. The capital improvement plan needs to be updated periodically to correspond with the city's overall budget. While promoting growth and development, the city should review impact fees for new development to offset demand put on existing infrastructure. This can ensure funds are in place to upgrade needed infrastructure.

Improve Drainage

Promote infrastructure that is unobtrusive and improves drainage. Permeable paving, bioretention drainage, and green space are all ways to improve drainage and collect/redirect runoff. Encourage private property owners to incorporate green infrastructure into their site plans. At the same time, these improvements add shade, aesthetic appeal, and character to the city. When selecting plants for green infrastructure, consideration must be made for native plants. Using native plants reduces the amount of replanting and watering that will be required. The danger of new development is how it will affect the current



infrastructure. A study is required to examine the drainage system before future development is permitted.

Paving Applications

Porous Pavements – a system used for surface paving that includes a subsurface gravel infiltration bed. The porous paving material (asphalt, concrete, or pavers) allows water to infiltrate through it and continue down through the gravel bed. This option can be used to detain runoff, thus saving land, and is particularly useful in urban redevelopment projects.

Selective Curb Treatment – eliminating curbs along the edges of paved areas or roads allows runoff to be directed into adjacent bioswales or rain gardens to provide water for vegetation. Alternatively, flat (ribbon) curb edges or curb cuts can be used to accomplish the same purpose.

Landscape Applications

Bioretention Areas – also called rain gardens – are shallow depressions that capture runoff. They are planted with a variety of trees, shrubs, and perennials that mimic upper canopy, middle story, and ground floor conditions. Native or native-adapted plants that possess the ability to form a dense root layer to cleanse pollutants from runoff and can withstand both drought and flood conditions should be chosen. Rain gardens can be used in residential lawns, in medians, along roadways, or in other areas adjacent to impervious surfaces.

Bioswales – used to convey runoff from paved areas to retention ponds. The use of bioswales to connect a series of rain gardens creates a green network effective at reducing the quantity and velocity of runoff. This can also result in increasing the time runoff is in a swale to allow for more significant infiltration and enhancing water quality.

Subsurface Infiltration Beds – a uniformly open-graded aggregate bed under a vegetated or paved surface. Provides storage for and infiltration of runoff. These beds are especially useful for athletic fields and parking areas.

Tree Trenches – a linear feature typically found along streets and sidewalks where runoff can be directed. These planted strips promote the health of street trees, especially when combined with structural soils designed to allow tree roots to penetrate more deeply than the compacted subsurface found beneath the pavement.

Street Bump-Outs – an extension of curbs that creates a widened landscape space to capture street runoff. Most effective when used at intersections, which increases their size and ability to handle more water. These bump-outs can be used in a retrofitting strategy for "greening" urban areas and traffic calming.

Flood Management

The city's building codes and ordinances guide and regulate construction in floodplains. The Special Flood Hazard Area is the zone that FEMA designates as the 100-year floodplain or an area that has a 1% chance of flooding annually (Zones A and AE). The low-lying riparian areas in the northwest side of the city are in the "A" or "AE" zone. The 500-year floodplain designation can better be explained as an area having a .2% chance of flooding annually (Zones B and X).

COMMUNITY RATING SYSTEM

As part of this effort to inspire communities to make themselves less vulnerable, the Community Rating System (CRS) was introduced to encourage communities to exceed the minimum NFIP requirements in exchange for monetary incentives. The CRS uses a class rating system from 1 to 9, with the goal being to reach a lower class rating for maximum incentives. Texas Target Communities, Texas Sea Grant, and The Hazard Reduction & Recovery Center at Texas A&M offer free training and workshops on the Community Rating System.

To help reduce the impact of flooding of community structures, Montgomery should look to participate in the National Flood Insurance Program (NFIP). The purpose of the program is to provide affordable flood insurance to property owners while encouraging communities to utilize flood mitigation strategies, such as adopting minimum building and development standards. Although participation in NFIP can be daunting for smaller communities (because of the amount of effort and resources required), as the city and its resources grow, joining the program will become a goal to keep insurance affordable in the city. The program requires the city to enforce the adopted floodplain regulations based on the Flood Insurance Rate Maps.

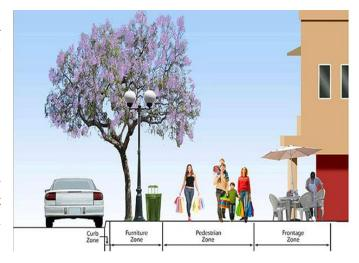
RECOMMENDATIONS FOR THE HISTORIC DOWNTOWN

Off-Street Parking

Additional Off-Street parking should be limited to parking structures and single-family homes in the area. On-street parking is essential along Liberty Street. On-street parking will help to act as a buffer between pedestrians and the street. Improving existing parking lots with signage and lines guide people into downtown.

Setbacks

A setback refers to how far back off the sidewalk or road a structure is. The zero-lot-line is the gold standard of walkability for areas around downtowns and business that require foot traffic. There is no off-street parking, aside from parking garages. In other words, no strip mall or big-box style parking.



Sidewalks

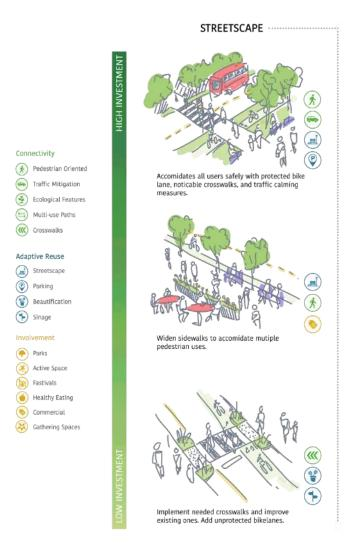
Sidewalks are essential for promoting commerce in the historic downtown. The more people you can attract to explore the downtown by foot, the greater the chance of them walking by a shop and becoming interested in their products. Because we want the downtown to be a social center of the city, the sidewalks should be no less than 7 feet wide! This width is considered wide enough for people to walk comfortably. If you want people to be window shopping and eating outside at cafes, the sidewalks need to have room for furniture, seating, and trees for shade. The more activity you want to happen on the sidewalk, the wider it needs to be. Bustling sidewalks can require 20 feet or more of width to accommodate all the activities without impeding traffic.

TEXAS MAIN STREET PROGRAM

This program is in line with the efforts to preserve the historic downtown that is already in place. Texas Main Street Program (TMSP) was created by the Texas Historical Commission in 1980 to revitalize and improve the economic health of historic resources with the help of local communities. Their mission is "to provide technical expertise, education, resources, and support to designated Main Street communities. The program guides communities through effectively preserving and revitalizing their historic downtowns, with the goal of improving the economy and stimulating job creation. The program utilizes the National Main Street Four-Point ApproachTM of organization, design, economic vitality, and promotion. Their approach to downtown revitalization is:

- Organization
- Promotion
- Design
- Economic Vitality

There are 89 official Texas Main Street communities across Texas with populations ranging from less than 2,000 to more than 300,000.



DOWNTOWN SITE PLAN

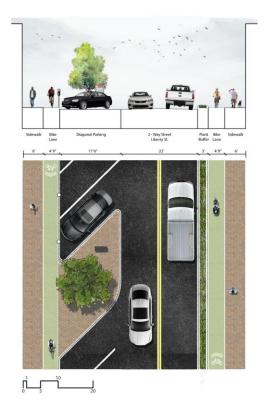
This design was based on community input to promote connectivity, safety, and increasing available parking in the historic downtown. A decision was made to stimulate commercial and residential growth in Montgomery's downtown area by creating an inviting, walkable experience that allows residents and visitors to shop, relax, work, and play in one central area. Focusing on pedestrian accessibility, mixed land use, and enhancing physical appearance are crucial elements that will support this goal. The design features consolidated parking, increased connectivity between amenities, and designates public green space, which makes use of underutilized amenities. Traffic calming strategies such as adding lighting, angled parking, bike lanes, sidewalks, signage, and plant buffers slow down the constant traffic passing through Montgomery. An art district implemented on the intersection of Liberty St. and Eva St./ Highway 105 promotes creativity within the community. Multiple business plazas were placed strategically throughout the downtown area to provide various gathering venues and income sources.



The figures show a closer look at Liberty Street and a proposed downtown square.

Highlights of this design include:

- Bike paths
- Sidewalks
- Improved parking
- Defined Crosswalks
- Bulb-outs
- Street Furniture
- Lighting

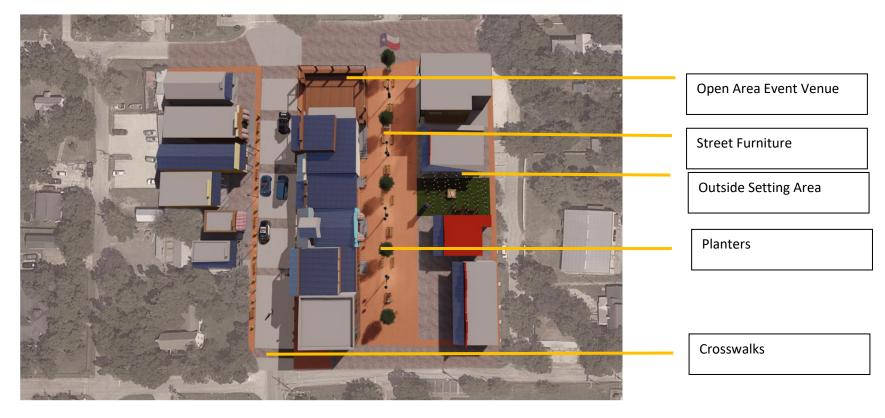




*Conceptual project by TAMU student

TAKING ANOTHER LOOK AT MCCOWN STREET

This design recommends the closure of McCown St. to vehicle traffic, effectively making it a pedestrian street. The design also includes an outside event venue for concerts and gatherings and an outside seating area with a fire pit for picnicking and nightlife.



^{*}Conceptual project by TAMU student

POSSIBLE PLAN FOR THE PLANNED DEVELOPMENT ZONE

This design strives to emphasize connectivity, adaptive reuse, and involvement in the city of Montgomery by linking existing and proposed amenities to encourage health and active living. Key features of this Master plan are increasing mixed-use, multi-modal transportation, and preservation of green space. This design increases housing density and population that support the increase in office space and commercial space. The three key goals of this conceptual student master plan are listed to the right. Elected and appointed leaders should study the goals and details included in this project as a guide when considering the quality of life new development proposals offer.

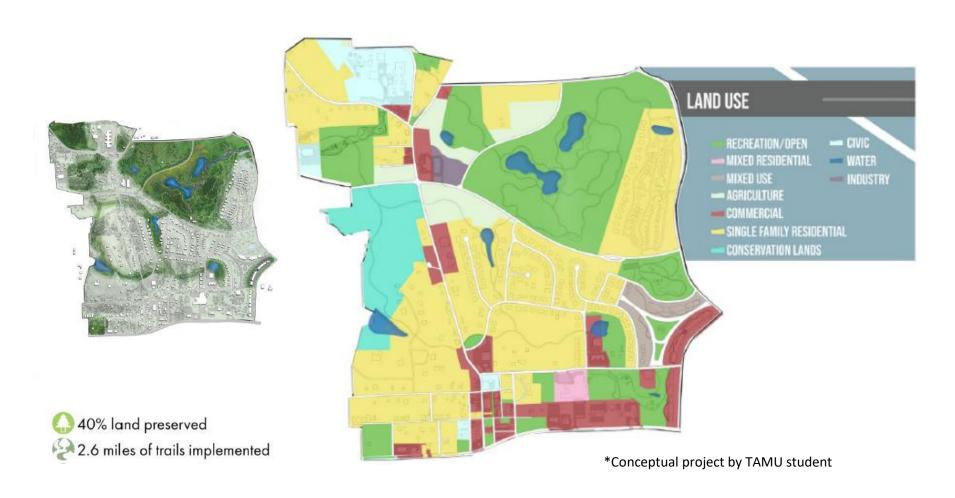


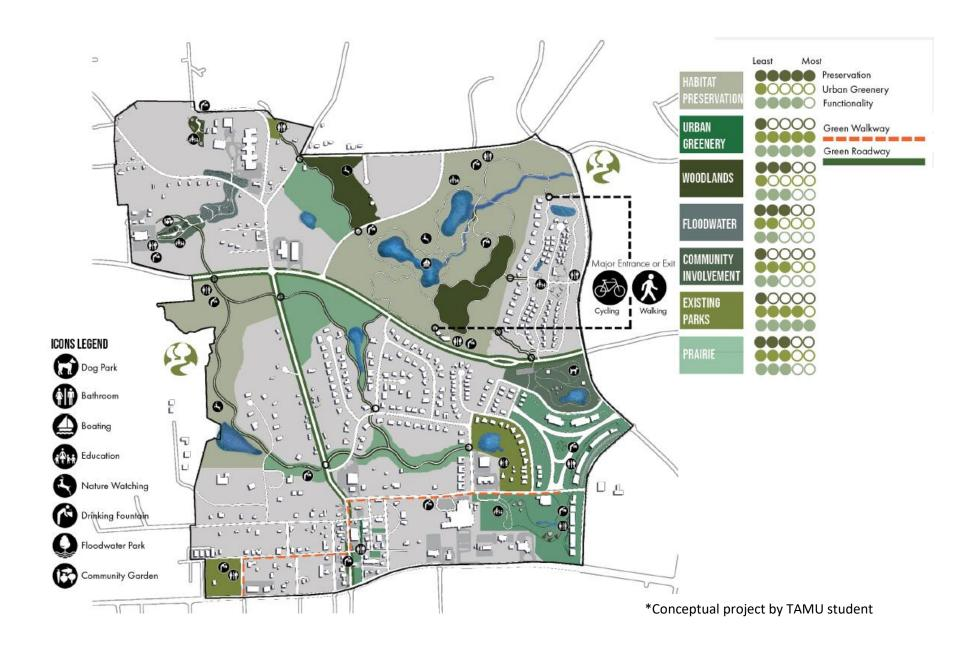






Details in the master plan include a commercial plaza with multi-use green spaces, several residential areas, a nature preserve with an educational center, a community park, and an educational garden, all connected by an encompassing biking/walking trail. These designs will complement the existing tourism industry of Montgomery by bringing in visitors to the outdoor recreation area and encourage them to interact with nature via boating, gardening, shopping, or merely observing nature.





REFERENCES

City of Montgomery. (2019b). Montgomery Police Department. Montgomery Texas. Retrieved from http://www.montgomerytexas.gov/default.aspx?name=city.pd

Municode (2019). Montgomery, Texas-Code of Ordinances. Chapter 98-Zoning, Article III-Districts and Zoning Map. Retrieved from https://library.municode.com/tx/montgomery/codes/code_of_ordinances?nodeId=COOR_CH98ZO_ARTIIIDIZOMA

This page intentionally left blank

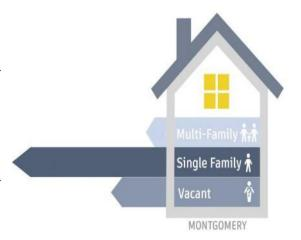


CHAPTER 4 HOUSING

2017 CONDITIONS

Housing is close to the heart of the American Dream. More than just a roof and shelter over someone's head, housing is safety, a place for family, love, and if done right, it is a home. This chapter examines the existing types of housing, the affordability of housing, and household characteristics. After this, the chapter discusses recommendations to meet the future needs of the community, promote quality housing, and safe environment for the community.

In 2017, the U.S. Census Bureau estimated that 441 households are located in Montgomery. Of those households, 51.61% are married-couple households, which is lower than the percentage in Montgomery County at 60.01%. Montgomery also has 60 single-parent households; 80 households of individuals living alone, and 25 households are composed of individuals who are unrelated but living together. (U.S. Census Bureau, 2017). These percentages indicate a lower number of single-parent households in Montgomery than Texas but slightly higher than Montgomery County.

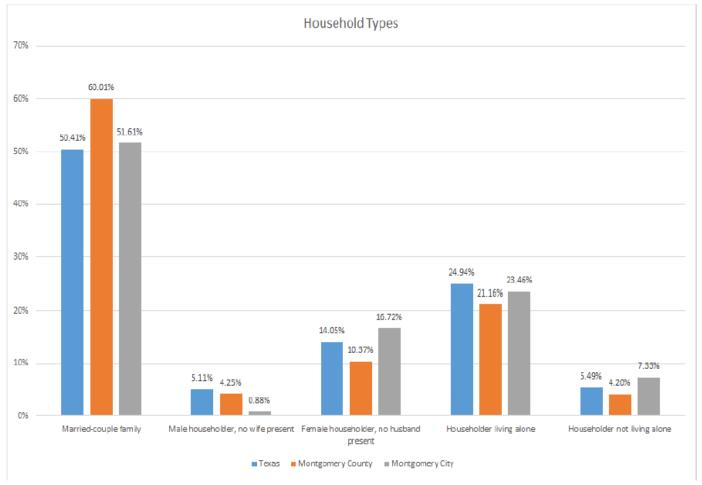


TYPES OF HOUSING

Montgomery is primarily a bedroom community where people own homes but travel elsewhere for work. The most substantial portion of available housing, 75.3%, units are single-family (1-unit detached houses). Out of the total 341 households in the city, about 176 are occupied by married couples, which contributes to 51.61% of the total households (U.S. Census Bureau, 2017j). According to the U.S. Census Bureau, Montgomery contains three male householders, 57 female householders, 80 householders living alone, and 25 householders living with people whom are not related to.

According to the U.S. Census Bureau, 2017, about 70.1% of the households are owner-occupied. This number has declined from the year 2000 (77.9%) and 2010 (75.9%) by about 7%. Despite this decline, Montgomery has a higher owner-occupancy rate than the Texas state average by about 8%. About 29.9% of the total housing units in Montgomery are renter-occupied housing units, which is a 6.8% increase from 2000. The data shows that there is an increase in the renter-occupied housing units by 7% from 2000 to 2017. This number reflects a decrease in owner-occupied housing units in the city. The percent of the population living on rent in Montgomery is almost equal to the county, which is 28.8% but is relatively less than the state, which is 38%.

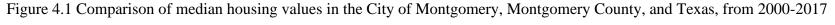
Comparison between types of Household in Montgomery City, Montgomery County and Texas, 2017

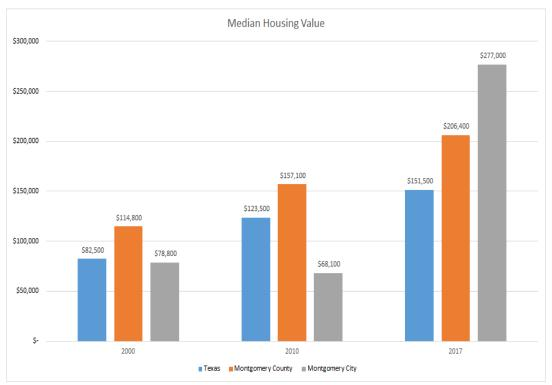


Source: U.S. Census Bureau, Table B11001, 2017j

HOUSING PRICES & AFFORDABILITY

Over the history of the city, Montgomery has seen fast population growth followed by considerable decline. Currently, the city is experiencing a large amount of growth as the greater Houston area grows, which is coinciding with increased housing costs. Housing prices have seen a steep increase in 2017 from \$68,100 to \$277,000, which is almost four times the price in 2010 (U.S. Census Bureau, 2010d & 2017i). This value signifies that the cost of living in Montgomery is very high compared to the state and county, thus posing a risk for low-income families in need of more affordable housing in the city. Ensuring the availability of affordable housing is important to the overall vitality of the community.





Source: U.S. Census Bureau, Table DP04, <u>2000b</u>, <u>2010d</u>, and <u>2017i</u>

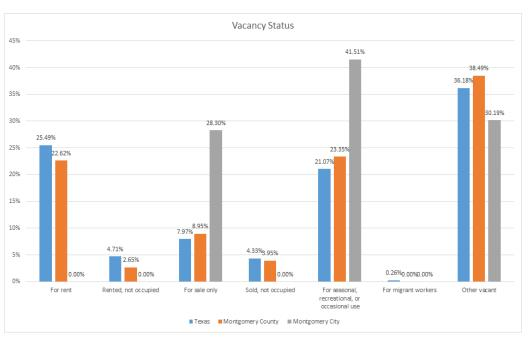
The housing affordability of a region is calculated based on the total household income and the monthly housing costs. The residents are termed to be living in an unaffordable house when the householder pays 30% or more of their income for housing costs (U.S Department of Housing and Urban Development (HUD). In the U.S, renter-occupied housing units commonly cost 30% or more of the total income of the household, thus making it unaffordable for a large population in the city.

Renter-occupied households with an annual income of less than \$35,000 (i.e., about 15.54% of the population) spend, on average, 30% or more of their income on housing. This shows that a significant portion of the population has a high housing cost burden. Though the city has a small population, more affordable housing policies are necessary to mitigate the rising housing prices and improve the quality of the life of the people.

VACANCY STATUS

Vacancy status can help us determine the housing demand of current types of housing in a community. Figure 4.2 shows that the majority of the vacant houses are for seasonal, recreational, or occasional use. A large number of homes in the city that are vacant are for sale, which is 15 out of 53 vacant houses. According to the 2017 Census ACS data, only fifteen of the total 394 housing units are vacant in Montgomery. In 2017 the vacancy rate of housing units in Montgomery was 13.5%, which is higher than both Montgomery County (8.4%) and Texas (11.1%). About 53 of 394 housing units are vacant in Montgomery. In 2010, the vacancy rate was 11% (i.e., 36 out of 326 housing units were vacant) (U.S. Census Bureau, 2010e). The rising vacancy rate could be the result of AirBnB rental homes or renovations of older housing stock.

Figure 4.2 Vacancy status of houses in Montgomery City, Montgomery County, and Texas, 2017



Source: U.S. Census Bureau, Table B25004, 20171

RECOMMENDATIONS

NUMBER OF HOUSING UNITS NEEDED

If the increase in population continues at the current rate, Montgomery will have demand for 500 new dwelling units over the 20-year planning period, which means that an annual average of 25 new dwelling units will be needed per year to replace older stock and meet future growth.

CREATING NEW RESIDENTIAL ZONING DISTRICTS

Residential lot sizes are determined by which residential zone the property is located. These zones control often have set limits, both minimum and maximum lot sizes, and setback regulations. Creating new zones or overlay zones that allow for a variety of lot sizes and housing types. This gives citizens more housing choices.

TYPE OF UNITS NEEDED

As highlighted earlier, more affordable dwelling units of all types are needed in Montgomery. The city will continue to see demand increase as long as Montgomery's population grows. Demand for affordable rental housing is increasing as Baby Boomer households downsize and Millennials form new families. Having new homes that are connected to the historic downtown will promote community connection for years to come.

AFFORDABLE AND WORKFORCE HOUSING

Quality affordable housing is needed to attract teachers, police officers, nurses, firefighters, and other key service providers to the community. Growth in lower-wage jobs (i.e., employment in retail, hospitality services, food services, and some health care professions) will increase demand for affordable housing. People working in lower-wage jobs would be able to afford rental homes in the \$350-\$825 per month range. For a household with a single wage-earner in the lowest wage jobs, Montgomery has few housing options available. Families with two wage earners in lower-wage positions also experience much difficulty in finding housing for about \$850 per month in Montgomery. Cities that have affordable housing discover that it improves the quality of life of residents by growing the community fabric. Housing choices leads to better health, adequate jobs, financial stability, security, and population diversity.

RENTAL HOUSING

Increased development of duplexes, townhouses, or apartments, should loosen the rental market by increasing the supply. New rental housing is unlikely to be less expensive than the existing rental housing stock unless it is subsidized. However, the development of new rental housing may decrease the growth in rental costs, especially in the long run.

MULTI-FAMILY HOUSING

Multi-family units tend to be smaller and more affordable than single-family homes. These smaller units can be an asset for people who are scaling back or who have less income to spend on housing. Multi-family units are also primarily rented rather than owned. In recent years, multi-family housing options have increased in Montgomery, with approximately 350 units available for market-rate or subsidized rent. Additionally, duplexes can be a way of increasing the density of housing and can be built in a similar style as single-family houses.

ADDITIONAL HOUSING DEVELOPMENT STRATEGIES

High-Density Zoning or Density Bonuses require or encourage developers to include more units within a given area. Increasing density in low-risk areas can draw development out of hazardous zones. Increasing density can also increase accessibility in areas where there are community facilities and amenities such as stores, schools, parks, and medical centers.

Mixed-Use Zoning allows a variety of land uses within one area or development. The most common application is combining multi-family residential units with commercial and office units. Uses can be in separate buildings or can share buildings. These combinations allow residents greater access to community facilities and amenities, much like increased density.

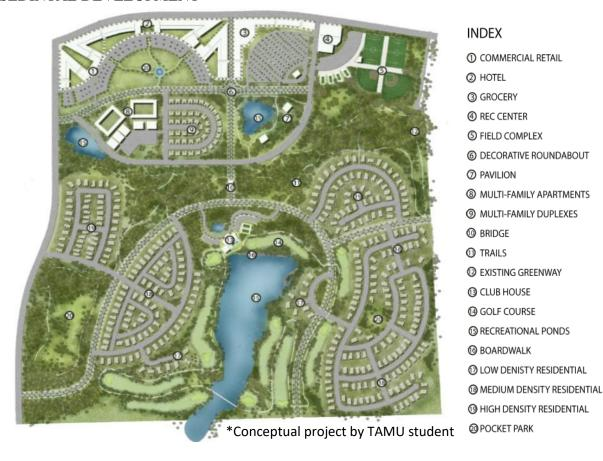
Inclusionary Zoning or Policies require or encourage there to be a certain percentage of affordable units within residential developments or mixed-use developments. The developments are commonly made up of multi-family units, but can also be for single-family units. The goal is to provide the same quality of housing and the same amenities to a variety of income levels and to eliminate the stigma associated with segregated "low income" or "affordable" developments.

Accessory Dwelling Units (ADUs) are typically smaller units constructed on lots with a larger primary housing unit, but the accessory unit can also be included in the primary structure. Most zoning ordinances restrict property owners from renting out accessory units. Communities that wish to accommodate more density, affordability, and rental units should include specific language in their ordinances for ADUs.

Tax Incentives or Abatements are exemptions, reductions, or delays in tax payments for developers. They can be granted when the property is purchased or while it is being developed. The developer benefits financially, but the city specifies how the incentives relate to increasing housing unit density or affordability.

POSSIBLE FUTURE MASTER PLAN RESEDINTAL DEVELOPMENT

This conceptual development is a family-focused community with an emphasis on healthy, active, and sustainable living, without the sacrifice of small-town charm. The location of this site is south 105 and east of FM 149 behind the existing shopping center. This area is currently undeveloped but is within one mile of the historic downtown and a public school.





The goals of this site design are:

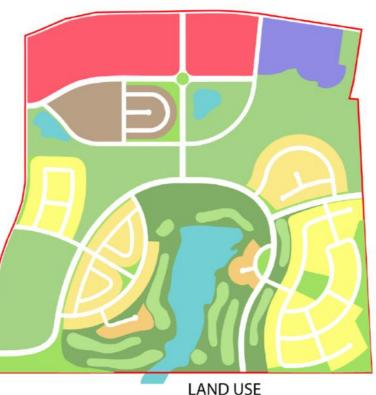
- Preservation of existing ecology
- Maintain greenspace
- Facilitate natural drainage
- Promote Activity Through Connectivity
- Increase sidewalks with buffers
- Promote Healthy and active lining
- Provide linkage to various amenities and downtown
- Appeal to Multiple Styles of Housing
- Mix of high and low-density lots
- Provide variations of single-family housing
- Increase property values with water frontage
- Promote Healthy relation between Natural and Build Environment
- Limit ecological footprint/impact
- Integrated designs that promote nature.

The master plan includes multiple land uses and residential types that will accommodate not only growing families but also has options for retirees that want to downsize. The development will help to residence active with a golf course, recreational ponds, rec center, and hiking trails.





*Conceptual project by TAMU student



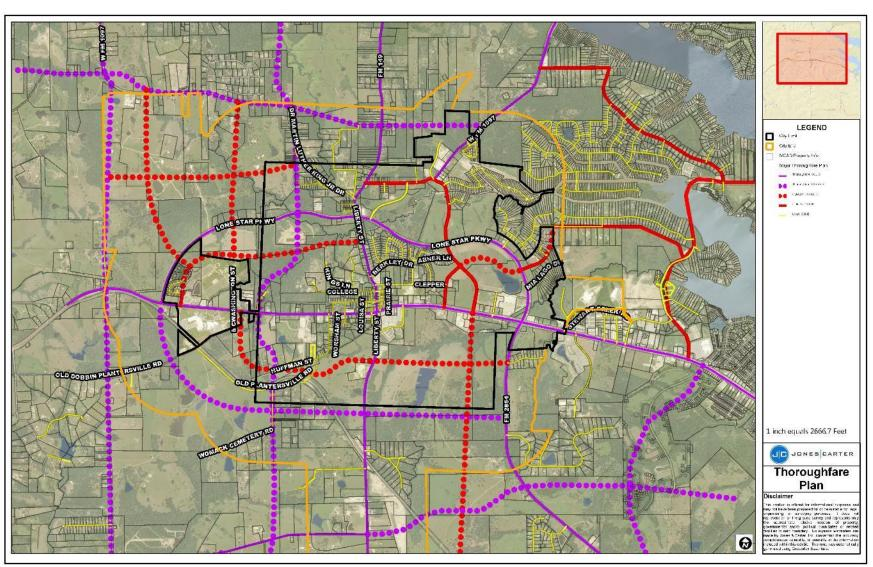
- **OPEN SPACE**
- **PARKS**
- LOW DENSITY SINGLE FAMILY
- MEDIUM DENSITY SINGLE FAMILY
- HIGH DENSITY SINGLE FAMILY
- MULTI-FAMILY
- COMMERCIAL
- **GOLF COURSE**
- REC CENTER/SPORTS COMPLEX
- WATER

This page intentionally left blank.



CHAPTER 5 TRANSPORTATION

City of Montgomery Thoroughfare Map



INTRODUCTION

Effective transportation planning eases movement and accessibility throughout the city. The influence of an adequate transportation system can also boost property values, build a cohesive community, and promote a healthy lifestyle. The chapter includes proposed to improvements to existing highways, transit options, and investment in alternate modes of transportation such as walking and biking. Driving is a major factor in the everyday lives of many citizens as a sizable majority drive outside city limits for work.

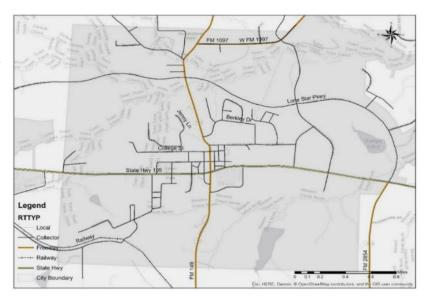
ROADWAY NETWORK

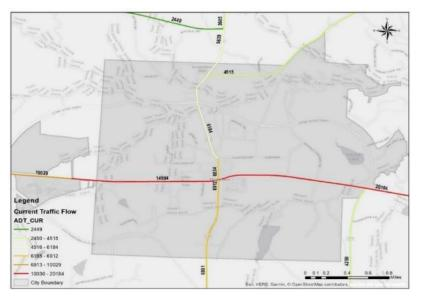
The roadway system in Montgomery is comprised of State Highways (SH), local collectors and arterial streets. Road transport is the essential mode of transportation here, and SH 105 and Farm-to-Market (FM) Road 149 form the skeleton of the road network. SH 105 stretches along the city center from west to east, serving as the main corridor of local traffic. The remaining roads that are also frequently used include FM 1097, FM 2854, and Lone Star Parkway, as seen in Figure 5.1.

MODES OF COMMUTE

The City of Montgomery is highly reliant on motor vehicles for transportation. According to a 2017 U.S. Census Bureau study, 72.64% of the commutes in the city were made by commuters driving alone. However, this is not as high when compared to the county and province averages where the city is located. The rate of driving alone is much lower than the county (82.07%) and state average (80.46%). This may be due to Montgomery's total area size. Also, more people in Montgomery City choose to carpool as their mode of transportation. As such, 14% of residents choose to carpool, which is 4.3% higher than the state and 5.56% higher than the county, respectively.

Figure 5.1 Road Networks in Montgomery, TX





ANNUAL AVERAGE DAILY TRAFFIC

The area with the highest road density is in the city crossroads at SH 105, and FM 149 intersect. The next high road density area is in the north of the city center, where the newly renovated Lincoln Elementary School is located. By measuring the annual average daily traffic data (AADT) from the Texas Department of Transportation (TxDOT), we have a better understanding of the current traffic volume. The study of traffic and the utilization of current traffic data helps to forecast future traffic demands and therefore satisfy the travel needs of growing community in Montgomery. According to TxDOT (2018), as of 2015, the busiest road in the city is SH105, with a maximum AADT of 20,154. The western section of SH 105 is not as busy as the eastern section, with an average of only 10,029 vehicles passing through daily. The difference between the east section and the west section shows that there is a larger population in the Montgomery going to and from Conroe compared to the population that commuting westward to Navasota. The second busiest road is FM 149, with daily traffic of 6912 vehicles (Texas Department of Transportation, 2018). The southern section has a more significant traffic flow than the north.

ROADWAY CLASSIFICATION SYSTEM

The traditional classification model provides a list of design standards and a base from which we can evaluate current conditions and future improvements and expansions. This method has also been adopted by the Texas Department of Transportation (TxDOT), and therefore it is often required when applying for federal grants. The classification is defined by the following hierarchy:

- Principal arterial (freeway and other): Movement-focused (high mobility, limited access)
- Minor arterial: Connects principal arterials (moderate mobility, limited access)
- Collectors: Connects local streets to arterials (moderate mobility, moderate access)
- Local roads and streets: Access-focused (limited mobility, high access)

PRINCIPAL ARTERIAL

The main goal of principal arterial roads is to provide connection between all freeways crossing the County and lower-level roads. Roads classified as principal arterial are characterized by their high traffic volume and speed. They are responsible for carrying a major part of the traffic that enters and exits the County, including special freight.

MINOR ARTERIAL

Minor arterial roads are also responsible for carrying a large portion of traffic and providing connection between freeways and lower level roads. Roadways classified in this category are different from major arterial mostly because they are designed to support local traffic and land access. Yet, due to their high levels of speed and traffic volume, minor arterials should not allow direct access to local neighborhoods and highly dense regions.

MAJOR COLLECTOR

Major collector roadways are responsible for taking traffic from local roads and connecting them to arterial roads. They are supportive of traffic circulation and land access, especially in more rural environments. Hence, major collectors operate at medium speeds and are highly signalized.

MINOR COLLECTOR

Minor collectors provide the same function as major collectors, with more emphasis on access and generally with lower speed levels. Minor collectors are also shorter in length and have intersections more closely spaced.

LOCAL ROADS

Local roads are responsible for connecting traffic to their final destination. They offer the lowest level of mobility and provide direct access to adjacent land. Due to their design characteristics, local roads should carry no through traffic movement nor should they be used for bus routes.

MEANS OF TRANSPORTATION

- Public transportation & Transportation for Health Services
- The city does not currently offer Public transportation. Additionally, rideshare services like Uber and Lyft have limited availability in the area.
- Meals on wheels does offer Curb-to-curb services in Montgomery County called Senior Rides. This program offers—for elderly or disabled individuals that are too frail to drive—rides to the grocery store, the local community center, and doctor's appointments. To qualify for this service, individuals must be 60+ years of age or have proof of disability and live in Montgomery county.



- Highways
- The transportation network in Montgomery contains one state highway, farm-to-market roads, park roads, and arterials (Figure 5.1). State Highway 105 runs east to west through the center of the city and it also serves as the leading collector of traffic.
- Railroads
- The Railroad only passes through the southwest corner of the city and is used only for freight. As such, it does not offer transportation opportunities for the community.
- The City of Montgomery does not have an airport within its city limits. Montgomery County has 14 airfields and airports, only two of which are open to the public. The closest major commercial airport, George Bush International Airport, is 50 minutes away. These public airports are available to Montgomery residents (Williams Airport 9X1) (Lone Star Executive Airport CXO)
- Regionally-Coordinated Transportation Plan

Montgomery County has been historically underserved by transit except for The Woodlands Express Park and Ride network and the relatively new fixed-route service inside the City of Conroe. Available federal funding for transportation has been especially challenging in the rural areas and locations that are part of the Houston Urbanized Area.

New service initiatives have occurred in the past few months as local officials, stakeholders, and current service providers have worked diligently in developing countywide coordination and connectivity in Montgomery County and improved community transit. Using the relatively new Conroe-Woodlands Transit UZA as the means to increase services countywide, Montgomery County has moved forward with efforts at county level coordination. Meeting bylaws were adjusted to facilitate extensive discussion of countywide mobility issues

besides matters relating to the UZA at its quarterly meetings. It is a unique practice designed to provide a forum for countywide mobility efforts. Recommendation #9 – The initiation of a concerted attempt to improve transit/mobility service in Montgomery County is one of the identified regional best practices. Initial actions are only in the preliminary phase. Continued coordinated action is recommended.

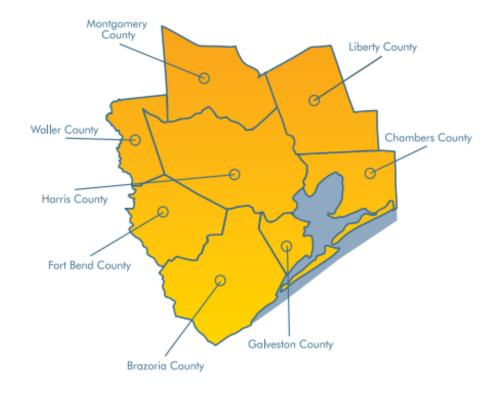
Montgomery County has a substantial rural population of about 150,000 (2010 census). However, the most significant component of its population is in the Conroe-Woodlands Urbanized Area (over 200,000 – 2010 census). Another portion of the county located near the Harris County border is part of the Houston UZA. Transit funding is challenging.

Montgomery County is part of the Houston Galveston Area Council and in included the 2040 Regional Transportation Plan (RTP).

The 2040 RTP provides a responsible guide for maintaining and improving the current transportation system and identifies priority transportation investments. The 2040 RTP is the latest update to a continuous planning process involving the eight central counties of the thirteen county Houston-Galveston Area Council (H-GAC) region. The recommended investments in this plan total approximately \$88 billion.

These investments are guided by the plan's goals to:

- Improve Safety
- Manage and Mitigate Congestion
- Ensure Strong Asset Management and Operations
- Strengthen Regional Economic Competitiveness
- Conserve and Protect Natural and Cultural Resources
- The investment priorities in the 2040 RTP represent priority investments within conservative estimates of



revenues available over the next 25 years. These investments are key steps toward the realization of the vision. These investments support one or more of the following strategies:

- Improve System Management and Operations (Maximizing reliability and efficiency of existing assets through Intelligent Transportation Systems, Traffic Incident Management, crash avoidance technology, etc.)
- Enhance State of Good Repair (Leveraging facility maintenance or scheduled replacement and with opportunities to improve facility design or operations)
- Expand the Multimodal Network (New or expanded facilities and services)
- Coordinate Development (Proactively planning for public/private partnerships advancing multimodal investments such as a regional extension of light rail, thoroughfare development, and a regional hike/bike trail system)


PUBLIC FEEDBACK

Access to safe and multi-modal transportation is key to the community's future. Results from public meetings show that the public desires more options for transportation. Most of the trips in the community are via their vehicles, but there is a demand for walkability, bike paths, and golf cart infrastructure.

Residents expressed interest in the City and Montgomery ISD partnering to evaluate and improve the logistics of bus transportation for students in the morning and afternoons. The geographic distribution of school campuses in Montgomery means a high number of bus trips across the City. Ensuring the efficiency of bus routes and timing will be instrumental in keeping traffic congestion to a minimum on school days. Key items are staggering school bus route times, the location of the current bus barn facility, and coordinating with MISD police for traffic control.

Safety is particularly important for residents. The traffic that flows through the town requires the development of traffic calming measures, especially in the historic downtown. While the community could be walkable, there is a limited number of sidewalks and crosswalks to do it safely.

Improved parking in the historic downtown is also a concern. During festivals and special events in the historic downtown exposes the problems with parking. Lack of wayfinding for parking, marked parking spots, and parking lot design are all things that can be addressed to improve the situation. Improving parking can make downtown more accessible and inviting to visitors.



RECOMMENDATIONS

With the population projected to increase by 300% by 2050, the traffic volume is expected to increase accordingly. In compliance with public demand and the desired future, the plan recommends a thoroughfare plan, expansion of sidewalks and bicycle routes in all parts of the city, golf carts, and a regional approach to serving the transportation needs of the community. Maintaining an effective partnership with Montgomery ISD will work to ensure school-related traffic challenges are addressed and mitigated.

SAFE AND EFFICIENT ROADWAY NETWORK

To maintain and enhance public safety, Montgomery needs to redesign critical roads and intersections to mitigate geometric and operational improvements. The city should maintain regular communication with TxDOT, the county transportation agencies, and local transportation stakeholders to update project needs and progress.

In areas of the city where crash severity is high, like the curve on FM 149 North at Martin Luther King, Jr. Blvd, studies (speed, traffic, and crash) need to be conducted to analyze traffic flow issues and promote the safety of travelers. Some things to implement near residential areas and community facilities are low-speed zones, chicanes, and diversions. Additionally, the city needs to provide adequate lighting, visibility, and wayfinding signage along major thoroughfares adjacent to commercial developments and public facilities. To ensure the quality and standard of the roads that get annexed, the city needs to coordinate street design standards with the county. The functional classification of roads needs to be updated based on the future thoroughfare plan.

FUTURE THOROUGHFARE PLAN

Thoroughfare planning plays a crucial role in public safety since it defines standards for road width, sidewalks, bicycle paths, and speed. It includes the functional classification of roads. The TxDOT functional classification of roads shows how different routes contribute to mobility and accessibility. The thoroughfare plan for Montgomery encompasses minor arterial, major collector, minor collector, and local roads. The arterial roads provide good mobility and are expected to have the right level of service. Collectors and local routes improve accessibility to publicly-used areas. Shared lanes and sidewalks cannot be part of arterial roads. Collectors need a moderate rate of movement and accessibility. Adopting a multi-modal connection helps to reduce traffic volume. Similarly, local roads need lower speed limits and adequate sidewalk space. Turn lanes need to be added and improved at the crossroads of FM149 and SH105.

Historic Downtown Street Design

Some projects will not only make the Historic Downtown aesthetically appealing but will also help support multi-modal transportation (pedestrians, bikes, cars). Furthermore, the inclusion of traffic calming measures will make this an environment that people will like to visit, congregate, and walk to/around. Traffic calming consists of physical design and other measures put in place on existing roads to reduce vehicle speeds and improve safety for motorists and especially pedestrians. Fixing the road and sidewalks should be one of the first steps for improving the downtown. The roads in the area desperately need their pavement markings repainted. This includes the areas for on-street parking. Sidewalks are lacking in many parts of the downtown area; where they do exist, they are only about 3 - 4 feet wide and are not connected throughout the area. Sidewalks need to be installed in the residential sections and connected to historic downtown. Suggested minimum width for sidewalks is 7 feet, but broader widths would be ideal.

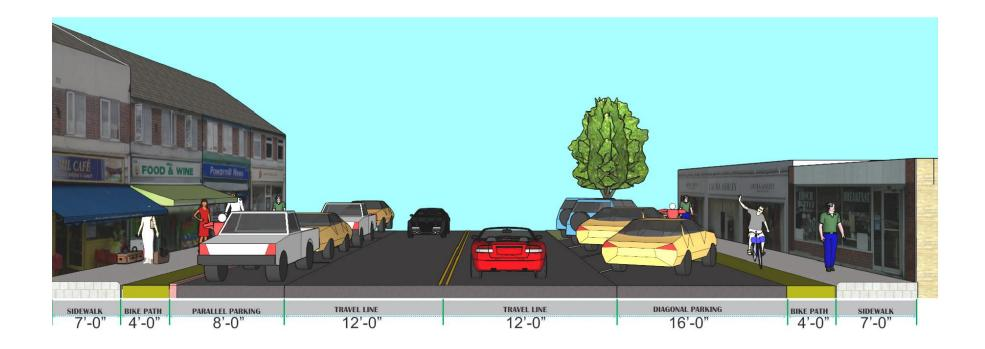
TRANSPORTATION AND PARKING							
Action Items	Timeline in years			Responsibility			
	1-3	4-5	6+				
Repaint Street Makings	Х			City			
Expand Sidewalks		Х		City			
Install Bulb-outs		Х		City			
Traffic Calming Measures		Х		City			

Creating Standards for Sidewalk and Bulb-outs. The intersection at FM149 & SH105 would be an ideal spot to introduce Bulb-outs. Bulb-outs can have the following benefits:

- -Increased pedestrian visibility at intersections through improved sightlines
- -Decreased pedestrian exposure to vehicles by shortening the crossing distance
- -Reduced vehicle turns speeds by physically and visually narrowing the roadway
- -Increased pedestrian waiting space
- -Additional space for street furnishings, planters, and other amenities
- -Reduced illegal parking at corners, crosswalks, and bus stops
- -Facilitated ability to provide two curb ramps at each corner

The Historic downtown area is also in need of crosswalk markings at road intersections.

Creating new crosswalk designs can help with traffic calming and the safety of pedestrians. Making crosswalks with bright colors or different textures helps to make both drivers and pedestrians attentive at these street crossings.



PLAN INTEGRATION

STREET TREES AND LANDSCAPING

Develop a Tree Master Plan to use as a framework to help guide tree planting within public and private property. A tree inventory of the community would be a useful project to begin the master plan effort.

Provide strategic tree plantings in the downtown, at key intersections, on vacant lots, and along the streetscape to provide shade, visual appeal, and help capture stormwater. Planting trees downtown is possible through using urban forestry best practices and close coordination with underground utilities and Montgomery's public works department.

The city should consult an arborist or other landscaping professional to understand tree and plant selection that helps reduce the need for and costs of maintenance.

IMPROVE LIGHTING DOWNTOWN

Encourage (and financially support/incentivize) businesses to leave porch/facade lights and window display lights on in the evening hours.

Provide mini-grants to businesses to add building facade and awning lighting to illuminate the sidewalks at night.

Incorporate pedestrian scale lighting into future streetscape engineering and design plans along the Liberty Street corridor.

Construct pedestrian scale lighting along the east and west sides of McCown Street along the sidewalks.

RESILIENCE AND GREEN STREETS

Develop a Tree Master Plan and Green Infrastructure Plan to use as a framework to help guide tree planting within public and private property.

Retrofit bulb-outs and provide strategic live oak tree plantings along Streets in the downtown, at key intersections, on vacant lots, and along the streetscape to provide shade, visual appeal, and help absorb stormwater.

PLAN INTEGRATION

SIDEWALKS, BIKE LANES, AND PEDESTRIAN SAFETY

Sidewalks are the most fundamental element of the walking network. They provide a dedicated space for pedestrian travel that is safe, comfortable, and accessible. The team recommends improving and expanding sidewalks in downtown including:

McCown St: Expand and fill in the gaps of sides of the street.

Caroline St: Expand sidewalks along both sides of the street to connect to the downtown. A crosswalk is needed to span across Liberty Street.

Liberty St: Expand and fill in the voids for sidewalks along both sides of the street, connect the two sections of the downtown together.

Bike Lanes: Provide on-street bicycle lanes along FM149 connecting to the parks, Historic downtown, and to the school.

Montgomery could consider a bike sharing program to encourage the use of bike lanes, decrease motor vehicle traffic, and provide more recreation options. Many different models exist. The city should conduct research to select the appropriate model and company.

Conduct a pedestrian/bicycle plan (scoping study) for Downtown Montgomery to identify gaps, destinations, alignments, and costs of the bicycle and pedestrian infrastructure improvements.

Systematically construct sidewalks and bike lanes along FM149 and SH 105, first filling in the gaps, and then expanding sidewalks and bike lanes to connect downtown to parks, city hall, and historical sites.

TRAFFIC CALMING AND INTERSECTION IMPROVEMENTS

Restripe crosswalk stripes on FM149to improve visibility of crosswalk. Add public art murals on crosswalks.

Implement intersection improvements, including crosswalk treatments, improved bulb-outs, including brick pavers/stamped concrete, raised intersections, street trees, and lighting. Intersection and crosswalk improvements should be made in close coordination with new public or private development

This page intentionally left blank.

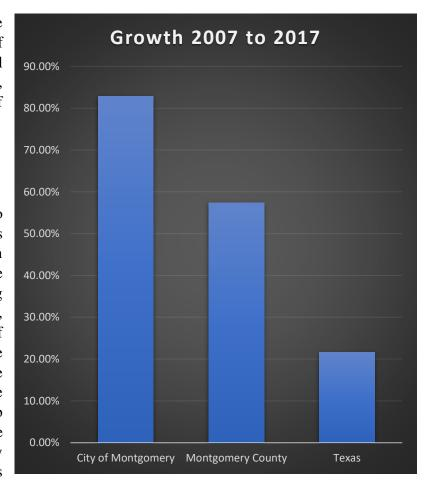


CHAPTER 6 ECONOMIC DEVELOPMENT

In this chapter, we will take a look at the economic characteristics of the city and compare it to the county and state to get a better understanding of the current conditions. The economic analysis will describe local industries, employment, and income of the community. Finally, recommendations will be made to address the future growth of Montgomery's economy.

CURRENT CONDITIONS

The City of Montgomery's economy is comparatively stable and is seen to be working towards development. About 686 people in total have their jobs in the city. Most people working in the City are employed in Accommodation and Food Services, Administration and support, waste management and remediation, and Retail Trade. Although the city is racing ahead in the accommodation and food services, it lacks in the Agriculture, Forestry, Fishing and Hunting, Information Services, Management of Companies and Enterprises Administration & Support services. One of the biggest strengths of Montgomery is the attraction of tourists in the city due to its historic downtown and community events. But on the other hand, the city should work on attracting more people by creating more job opportunities in the city. A large number of the population coming into the city for employment as well as the number of people going out of the city for jobs is a threat to the city as it may generate more significant problems such as traffic congestion and a rise in housing prices.



INCOME

The median family income for the City of Montgomery in the 2017 was \$80,000 per year, which is a 74% increase from \$46,000 per year in 2010 (U.S. Census Bureau, 2017m). The median household income for Montgomery (\$61,131) is lower than that of Montgomery County (\$74,323) but is higher than Texas (\$57,051) and United States (\$57,652). Montgomery County has a higher median household income than anticipated. Table 6.1 below compares the family, household, and per capita incomes for the City of Montgomery, Montgomery County, Texas, and the United States.

Table 6.1 Income Overview for Montgomery City, Montgomery County, Texas, and United States, 2017

	Montgomery City	Montgomery County	Texas State	United States
Median Family Income	\$80,000	\$87,145	\$67,344	\$70,850
Median Household Income	\$61,131	\$74,323	\$57,051	\$57,652
Per Capita Income	\$31,814	\$38,012	\$28,985	\$31,177

*2017 Inflation-Adjusted Dollars

Source: U.S. Census Bureau, Table DP03, 2017m

EMPLOYMENT

In 2017, the total civilian labor force in Montgomery was 426. Out of these, eight are unemployed, which results in an unemployment rate of 1.8%. The unemployment rate is defined as the share of the population 16 and over in the civilian labor force who are jobless. This is much lower compared to 4.8% for Montgomery County, 5.8% for Texas, and 6.5% for the United States (U.S. Census Bureau, 2017m).

ECONOMIC GROWTH

The city experienced significant economic growth from 2007 to 2017. During this time, the number of jobs in Montgomery increased by 82.9%, from 375 to 686. This growth rate is statistically higher than Montgomery County (57.4%) and Texas (21.6%). From the year 2007 to 2017, the two largest growing industries by the number of jobs are Accommodation and Food services, which added 123 new added jobs, which is a 121.78% growth, and Public Administration, which added 98 new jobs. This is consistent with growing bedroom communities. During this time, Montgomery has lost 16 jobs in construction and 36 Administration & Wastewater management. Table 6.2 below shows the absolute change in the total number of jobs in Montgomery from 2007 to 2017. But, overall jobs in Montgomery will grow at a similar rate as population growth.

Where Workers Live - All Jobs

	2017		
	Count	Share	
Conroe city, TX	100	14.6%	
Houston city, TX	34	5.0%	
The Woodlands CDP, TX	20	2.9%	
Huntsville city, TX	8	1.2%	
San Antonio city, TX	7	1.0%	
All Other Locations	517	75.4%	
Total Jobs	686	100%	

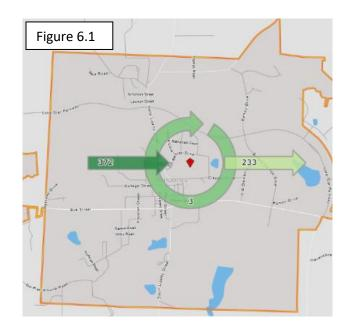
Table 6.2 Jobs by NAICS Industry Sector					
	2017		2007		
	Count	Growth	Count		
Accommodation and Food Services	224	121.78%	101		
Public Administration	114	612.50%	16		
Retail Trade	82	30.16%	63		
Health Care and Social Assistance	39	225.00%	12		
Professional, Scientific, and Technical	35	250.00%	10		
Services					
Mining, Quarrying, and Oil and Gas	31	3000.00%	1		
Extraction					
Construction	29	-35.56%	45		
Manufacturing	29	-35.56%	45		
Finance and Insurance	21	600.00%	3		
Utilities	19	1900.00%	0		
Real Estate and Rental and Leasing	17	750.00%	2		
Other Services (excluding Public	14	366.67%	3		
Administration)					
Transportation and Warehousing	11	57.14%	7		
Administration & Support, Waste	11	-80.70%	57		
Management and Remediation					
Arts, Entertainment, and Recreation	7	700.00%	0		
Wholesale Trade	2	-33.33%	3		
Educational Services	1	-85.71%	7		

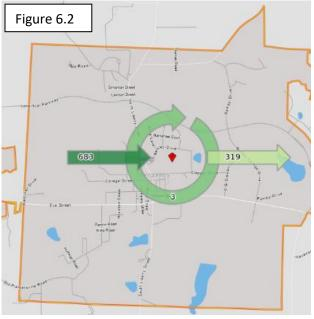
INFLOW OUTFLOW

The inflow-outflow analysis measures the inter-regional commute for jobs within the geographical area. It should be noted that the total employment count used for this analysis is incomplete and hence, has its limitations. For this report, the observations and comparisons have been carried out from 2017 and 2007.

In 2017, out of the total 686 jobs in the City of Montgomery, only 3 workers (0.1%) lived and worked in the city. This number has not increased since 2007, where only 3 workers (.4%) out of 372 lived and worked in Montgomery. There is a large population that is employed in Montgomery but lives outside the city, i.e., 683 workers in 2017, which was almost half in 2007 with 375 workers.

It must also be noted there are 319 people who live in the City of Montgomery but work out of town. Figure 6.1 and Figure 6.2 show the inflow/outflow of jobs in the City of Montgomery in 2007 and 2017, respectively. The high number of workers who travel to/from Montgomery for work is mainly due to the proximity of neighboring cities of Conroe and Houston other locations inside of Montgomery County. Conroe is one of the major cities where people live and travel to Montgomery for work. Even with the over 80% increase in jobs located in the city of Montgomery, it has not resulted in an increase in the number of people that both live and work in the city.





COMMUNITY INPUT

Promote a more diverse and resilient economy.

Many of the residents have expressed the importance of Montgomery moving towards a more robust and diverse economy in the future. To do so, the city must promote local businesses and help new businesses succeed. Helping established businesses thrive while welcoming more industrial and commercial businesses can help create more jobs and opportunities for the residents of Montgomery. Supporting small local businesses offers the opportunity to help boost the local economy, provide jobs for Montgomery residents, and strengthen the community as a whole. A business recognition program would be one way to highlight places that represent city values and have a positive impact in the community. By providing appreciation, Montgomery can create a sense of community and encourage other local businesses to adopt community-based strategies. Additionally, it is important to encourage local businesses to engage, participate, and assist in local events whereby the city can promote their presence. The city could provide tax incentives to women-owned and historically under-represented businesses. This can be done by levying tax incentives, providing counsel, and marketing aid to these emerging markets. By promoting diversity of the economy, as well as its participants, Montgomery can aim to increase total job employment while creating a more sustainable local industry.

Montgomery has an active Economic Development Corporation that helps to provide resources for existing businesses and enhances infrastructure in the City, but the EDC can only do so much. The city needs to further its partnerships with the area Chamber of Commerce to pursue new economic growth strategies. Strategies to attract higher-paying jobs require a multipronged approach that will need to include tax incentives and enhanced infrastructure to attract target industries.

ECONOMIC DEVELOPMENT POLICIES AND INCENTIVES

Tax Increment Financing (TIF) or Tax Increment Reinvestment Zone (TIRZ) are similar methods of using tax revenues for redevelopment. The methods start with the local government designating an area that is expected to accrue more tax revenue after redevelopment. The local government then borrows money from another entity or sells bonds to make improvements to the area (e.g. installing utilities and other infrastructure, purchasing properties, and demolishing or enhancing structures). After private development occurs in the area, and tax revenue increases to anticipated levels, the amount over the pre-development taxes pays off the loans or bonds.

Tax Abatement exempts a property owner from all or part of their property taxes as they develop/redevelop and the property value increases. The property owner and taxing entity agree on the length of contract, the conditions for improving the property, and the ultimate use of the property.

SUPPORT FOR EXISTING ECONOMIC ASSETS

The historic downtown is a huge asset for Montgomery's economy. More can be done not only by the city but by NGO's to revitalize the historic downtown. First step should be to create a downtown task force to help guide downtown revitalization efforts. Develop and incorporate streetscape guidelines into the planning process of future downtown development. Start programs that incentivize businesses to improve the appearance of building facades and landscaping in the downtown area. Make the area a place to gather by installing street furniture, such as benches and chairs, and public art that promote Montgomery and represent the community.

Businesses are currently reeling as a result of the current disaster that has forced many to close their doors. Montgomery EDC has been assisting local businesses during this troubling time. A business needs assessment study should be conducted to facilitate more business reopenings and a return to regular business hours considering the current COVID-19 pandemic. The Historic District Overlay Code could be reassessed and updated. The EDC and the Chamber of Commerce should arrange professional assistance for businesses to cultivate their merchandising and websites. Special events, like the Sip-N-Stroll, are even more critical in letting residents and visitors know that Montgomery is open and ready for business. New media campaigns should be developed to communicate specific, current information that small business are open.

STRATEGIES AND PROGRAMS TO FOSTER A SKILLED WORKFORCE

As the workforce grows over time with new or returning residents, marketing strategies and recruitment sessions should be developed to connect existing companies to potential employees. The City and the Economic Development Corporation (EDC) should identify new target industries and generate a stronger demand for workers. An assessment of the strengths and weaknesses in the existing workforce can help the city and the EDC establish professional training programs to advance local skill sets. Partnerships with the HGAC and local universities and organizations can create job fairs and seminars to encourage entrepreneurship and coach people on business trends, resumes, and interviews. Furthermore, it is important to get young people involved in the workforce, so mentorship and internship programs should be developed for high school students. Opportunities could be offered by the local government, nonprofits, and businesses.

CASE STUDY: ECONOMIC REVITALIZATION - DOUGLAS, GA

Douglas is a small town in Coffee County, Georgia with a population of about 12,000. Up until the 1950s, the economy was driven by agriculture, but over time the Douglas-Coffee County Economic Development Authority sought to diversify. After some initial successes with the manufacturing industry, jobs declined in the early 2000s.

Cooperation among the city, county, business community, education institutions and civic leaders has been the basis for Douglas' economic development strategy. In addition to bringing in manufacturing jobs, the city has focused on small and local businesses. Leaders in the community recognized that development of small business would support a more diverse economy and provide services that could attract industrial employers as well.

In the late 1980s, a Main Street Program was initiated and aimed to preserve the heritage and improve the aesthetics of Douglas' downtown area. Through a series of grants and matching funds, storefronts were restored and improved, and a streetscape project added trees, landscaping, lighting, and sidewalks with decorative brickwork. These improvements made the downtown area a community gathering place and spurred a "Second Saturday" market for artists, farmers, and other vendors. In 2007, when the city's comprehensive plan was updated, the plan included strategies to continue improvements, a mix of businesses, and redevelop vacant lots. Between 1995 and 2012, the vacancy rate in downtown dropped from 25% to 6%.

In 2002, a new director of entrepreneur and small business development, within the Chamber of Commerce, initiated a document outlining permitting and zoning processes, tax policies, business loans, and other resources. Additionally, the Chamber began offering programs for new business owners by connecting them with experienced business owners, providing training for workplace and community leadership skills, and encouraging community members to shop locally by giving discounts.

In 2004, Douglas and Coffee County were the first community in Georgia to be recognized by the state for its strategies and commitment to support local entrepreneurs. The decisions of the city and county to improve the economic environment for businesses and consumers helped Douglas become a more welcoming place for entrepreneurs and created nearly 800 new jobs.

CASE STUDY: DOWNTOWN REVITALIZATION - MOUNT MORRIS, NY

Mount Morris, New York is a small village south of Rochester in Livingston County with a population of 2,929. Historically, its economy was driven by farming, commercial agriculture, and milling. The local farms and businesses were able to ship goods directly to markets via the Genesee Valley Canal and, later, a new rail line. Yet, the village and many surrounding communities fell into decline when manufacturing jobs left the area. In the 1970s, a new expressway and competition from big box stores also drew attention away from downtown Mount Morris and left storefronts empty and falling into disrepair.

The Livingston County Development Group (LCDG) stepped in to help revitalize the economy. The group supported small businesses, encouraged entrepreneurship, and promoted downtown revitalization. LCDG began to provide instruction, technical assistance, relocation services, and a loan fund for start-ups or expansion expenses. They subsidized rent, put together a catalog of downtown businesses, and advertised the community to developers with the hopes of bringing in investments.

Greg O'Connell, a developer and a graduate of State University of New York (SUNY) - Geneseo found Mount Morris to be a significant investment opportunity. He spent over \$2 million on purchasing and restoring 20 downtown buildings. He provided lower rent for businesses to help them get a head start and, in exchange, requested more dynamic downtown activities such as longer hours one night a week. Renting out second story apartments also gave O'Connell a return on his investment.

Mount Morris worked to get the whole community involved in the downtown revitalization efforts, so it took advantage of its proximity to SUNY-Geneseo. By enlisting O'Connell's alma mater, the students helped with projects related to beautification and event publicity. O'Connell created and funded the position of Main Street Manager for which a SUNY student works to coordinate advertising and social media for downtown businesses.

The efforts of O'Connell and other community leaders have brought downtown Mount Morris back to life by filling vacant storefronts with new businesses such as a cafe and bakery, a barbershop, and antiques dealer. In 2010, the village received a "Restore NY" grant to preserve and repurpose an old downtown theater building. Some business owners have been successful enough to open new establishments as well.

This page intentionally left blank.



CHAPTER 7 COMMUNITY FACILITIES

Community facilities give the public access civic services, education, and healthcare. These facilities stability bring can and into the investments neighborhoods making up a community. As a city grows and attracts new residents and businesses, the services and facilities will play a major part in the success and further development. We will look at the existing facilities and services in Montgomery and provide recommendations to maintain. improve, and expand these services for accommodating the needs of present and future residents.

Bois D'Arc Bnd **Public Schools** Museums & Historic Placemarks Medical Facilities City Hall & Police Department Community Centers Fire Station 51 0.5 0.75 C.B Stewart West Branch Public Library Montgomery Sources: Esri, HERE, Garmin, USGS, Intermaç Kong), Esri Korea, Esri (Thailand), NGCC, © O ISource: Google Earth, 2019

Figure 7.1 Community Facilities in Montgomery, Texas

SCHOOLS

One thing that attracts young and growing families of Montgomery is the fact that it has four good public schools within in the city. Montgomery Independent School District (ISD) serves not only the city of Montgomery but also the surrounding county. For Montgomery ISD, from 2017 to 2018, there were 8,730 students enrolled within the school system. There are currently 10 schools within Montgomery County but only 4 of them are located inside of the city. The Texas Education Agency (TEA) 2018 Accountability Rating System broke down the standards met in the district as a whole and for each school, as seen in Table 7.1.

Table 7.1 Montgomery ISD and Campus Accountability Rating of 2018

District/Campus Name	School Type	Grades Served	2018 Accountability Rating
Montgomery ISD			В
Lincoln Elementary	Elementary	PK-04	Met Standard
Montgomery Intermediate School	Intermediate	5	Met Standard
Montgomery Junior High	Middle School	06-08	Met Standard
Montgomery High School	High School	09-12	Met Standard

Source: Texas Education Agency, 2018a

In 2018, Montgomery ISD was graded a "B" for overall performance meaning the district has served many students well, encouraged high academic achievement, and created an opportunity for academic growth for most students (TEA, 2018b). All schools in Montgomery ISD met standard ratings for acceptable performance, as indicated by the Texas Education Agency. Two new schools, Lincoln Elementary and Lake Creek High School joined Montgomery ISD and welcomed new students in August 2018. Lincoln Elementary School, prior to its grand opening, was once known as Lincoln High School—during the time before desegregation—served as an institution for African

American students in Montgomery (Summer, 2018). Thus, the school represents the history of Montgomery as well as the bright future ahead for young students. As Montgomery and Montgomery County continue to grow in population, the two additional schools may help alleviate crowding that could occur within Montgomery ISD.



Figure 7.2 School in Montgomery, Texas

Source: Montgomery ISD, 2019

HEALTH CARE & MEDICAL FACILITIES

It is crucial that all residents have convenient access to health clinics, acute care, and emergency services. Montgomery has available dental care facilities, primary care centers, and assisted living within its city boundaries. However, there are no hospitals in the city. For example, the Houston Methodist Primary Care Group, located near the center of Montgomery, helps residents with sick visits, physicals, flu shots, and preventative medicine. Although, if a resident needs intensive care, medical emergency care, or specialized medical treatments, they would need to visit facilities in surrounding areas such as Conroe, The Woodlands, or Houston.

GOVERNMENTAL INFRASTRUCTURE

The governmental facilities in Montgomery include its City Hall, two community centers (Lone Star Community Center operated by Montgomery County Precinct #1, and the Montgomery Community Building, a city-owned facility), Charles B. Stewart-West Branch Library, a police station, and a fire department, as seen in Figure 7.1. The Montgomery Community Building is in the heart of Montgomery. The Community Building is located on the site of the first Montgomery County Courthouse that was county seat until 1889 (Historical Marker Vagabond, 2018). Located on-site of the Montgomery Community Building is a display of the Montgomery County Jail used from 1855 until 1889 (Historical Marker Vagabond, 2018).





The Charles B. Stewart-West Branch Library opened in a donated, rent-free space in 1988. This location was later purchased, expanded, and opened to the public in 1992. A new location and construction became possible several years later, in part due to land donated by Philip and Holly LeFevre. The current location of the Charles B. Stewart-West Branch Library held its Grand Opening in the spring of 2006. Today, the branch serves more than 15,000 cardholders (Memorial Library System, 2020). In addition to books and movies, the Library offers computers, printing, Internet access, training classes, meeting/study rooms, and book clubs for all ages. Currently this branch of the Montgomery library system has 15 employees and has noticed an increase in the amount of people participating in children story times and work groups that have started to cause a strain on available space inside the library.

FIRE & POLICE SERVICES

The Montgomery Fire Department, Fire Station 51, is located next to Hwy 105 and is the only fire station in the city boundary. Fire Station 51, seen in Figure 7.5, is part of Montgomery County Emergency Service District (MCESD) #2, a government agency that oversees fire prevention, fire suppression, rescue, and emergency services (Montgomery-Fire, 2019). The Montgomery County ESD #2 currently caters to the City of Montgomery, Dobbin, and surrounding communities such as Walden and Bentwater.

The Montgomery Police Department is located within Montgomery City Hall. There are currently twelve full-time sworn peace officers with one reserve officer (City of Montgomery, 2019b). The department currently has a total of 11 patrol units in operation. Montgomery PD provides protection of life, property, maintaining peace, high visibility, criminal and drug interdiction, and community building.



PARKS WITHIN MONTGOMERY

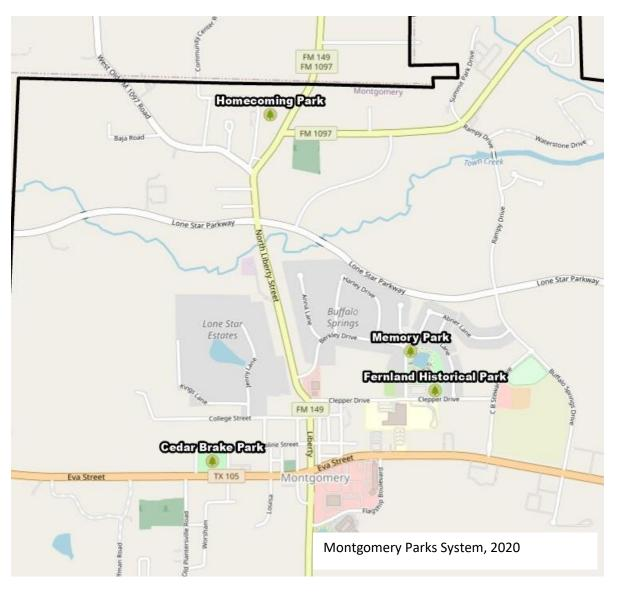
Montgomery has four parks in its park system; each park reflects the support and spirit of community members.

Two of the City's parks feature outdoor recreation equipment and attract a number of community residents to each for walking, basketball, sand volleyball, and playgrounds—Homecoming Park and Cedar Brake Park.

Cedar Brake Park is a 5-acre park along SH 105 located in the historic residential neighborhood west of downtown. The park gets its name from the stand of century-old cedar trees that can be found throughout the park.

Homecoming Park is located on Community Center Drive next to Lincoln Elementary School. The land for Homecoming Park was purchased by the City in 2002.

Memory Park and Fernland Historical Park are adjacent to one another and located behind the Charles B. Stewart Library with a variety of park features such as gardens, ponds, and walkways; public interest and community input brought forth the need to continue development of features that reflect the community, such as a children's wall (Meyer, 2011).



MUSEUM AND HISTORICAL LANDMARKS

Montgomery caters to a variety of historical landmarks and sites due to its rich history dating back to the 1800s. The N.H. Davis Pioneer Complex & Museum, located in the center of Montgomery, displays an array of period memorabilia within a pioneer house (Texas Forest Trail, 2019).

The Fernland Historical Park, located adjacent to the C.B. Steward West Branch Library, houses many restored and preserved historic buildings that represent early Texas architecture (Fernland, 2019). Many buildings were relocated to Montgomery, for example, the Jardine Cabin, which was built in 1826 and moved from Walker County to Montgomery County in 1976, seen in Figure 7.7 (Fernland, 2019).







Photos of Fernland Historical Park, 2019

PUBLIC WORKS

Public Works Department oversees water and sewer utilities, street repair and maintenance, drainage maintenance, building facility maintenance, parks maintenance, and ROW mowing. The department currently has 6 public works employees. One director, one foreman, and 4 crewmembers. Because the department is small, the city utilizes contractors for water and sewer operations, and ROW mowing. The public works department has access to four crew trucks, a backhoe, mini excavator, a 6-yd. dump trailer, one lowboy trailer, a single equipment trailer dedicated for a mini excavator, a pressure washer trailer mounted rig, and a line striping machine.

COMMUNITY EVENTS

Festivals and events are great ways to make use of the community facilities while promoting community wellbeing. Montgomery has 11 different events and festivals that not only serve its community but also bring in tourists.

<u>Antique Festival</u>: The Annual Antique Festival occurs in downtown Montgomery each May and it is free to the public. This festival shows off Montgomery's historic downtown and its local businesses.

<u>Freedom Fest</u>: This festival, put on in July by the Montgomery area Chamber of Commerce, celebrates Independence Day. The festival includes a parade, BBQ cook-off, a baking contest, and vendors.

<u>Sip-n-Stroll Farmers Market</u>: Located in the heart of historic Montgomery each Thursday of the month from 4:30 pm to 7:30pm. The farmers market offers homegrown produce, fresh artisan foods, local wine, and live music.

Other events include, but are not limited to: Water Party at the Community Center (July), Snowballs with the Mayor (August), Wine Fest (September), Texas Flag Celebration (October), Light up the Park (First Saturday in December), Christmas Parade & Cookie Walk with Home Tour (Second Saturday in December), Lone Star First Saturday, and Movie Night in the Park.



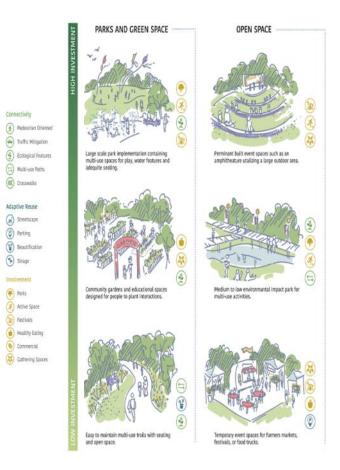
PUBLIC FEEDBACK

As Montgomery continues to grow, residents and tourists will desire places for recreational activities. Parks provide quality-of-life and can impact whether residents and businesses move to a community. Public feedback shows that there is a section of the community that desires better use of and updates to the Community Building. Community members also are requesting more sidewalk and bike path connections from residential areas to these parks and historical sites. There is also a desire for more amenities in these parks. The lack of basketball courts, tennis courts, splash pads, and other sports fields was repeatedly brought up. While there are sports facilities in the community, they are often located within the school grounds and not available to the public. City facilities such as City Hall will have to accommodate additional staff to handle the additional workload of a growing city. City leaders should consider facilities planning as part of a long term strategy to respond to growth.

RECOMMENDATIONS


Montgomery is a beautiful historic community that offers excellent parks and a historic downtown. Investments in public parks and spaces to increase the number of recreational facilities will better meet the needs of future and current residents. The city should leverage funding for park maintenance and green infrastructure projects. It is recommended that the city adopt a trail dedication ordinance that requires land dedication (or fee-in-lieu) for trails, parks, and improvements. This ordinance needs to require developers to dedicate and construct trails or to invest in public spaces.

The city needs to increase the number of public facilities to meet the needs of current and future residents of all ages. The city needs to collaborate with Montgomery ISD to provide neighborhood parks by considering keeping school playgrounds open after hours for the use of residents in neighborhoods near schools. The city should also partner with the Nature conservancy groups to identify future parkland and open space in the floodplain suitable for wildlife habitat, floodplain mitigation, or wetland banking.




AMENITIES AND BEAUTIFICATION


Montgomery needs to enhance and maintain its small-town charm, which is a surefire way to attract investment and tourists. Installing branding and wayfinding signs will let passers-by know they have entered someplace special. This could be gateway signs along HWY 149 letting people know they have just crossed into Montgomery's historical downtown "The Birthplace of the Lone Star Flag". The city can also create ways to promote increased activity McCown Street and in community parks during the day. This can be done by providing movable tables, chairs, and umbrellas. Moveable furniture provides maximum flexibility by allowing users to sit alone, in groups, in the sun, or shade. If there are concerns of theft, chairs and tables can be secured with long-locked cables that still allow portability within a certain distance. Ideally, the tables and chairs would only be secured overnight to ensure maximum flexibility. Montgomery should continue to provide public restrooms in any public park improvements, and in the downtown area. Give tourists more reasons to stay! The City could also consider setting aside funding for public artwork and historical programming. One could even envision the development a one percent-for-art-ordinance in Montgomery. A "one percent for the arts" program specifies that one percent of eligible city capital improvement project and private development funds be set aside for the commission, purchase, and installation of artworks, including art-related events and creative place making in Historical markers and downtown. Finally, all these amenities will require the requisite infrastructure to connect them to historical building and homes.











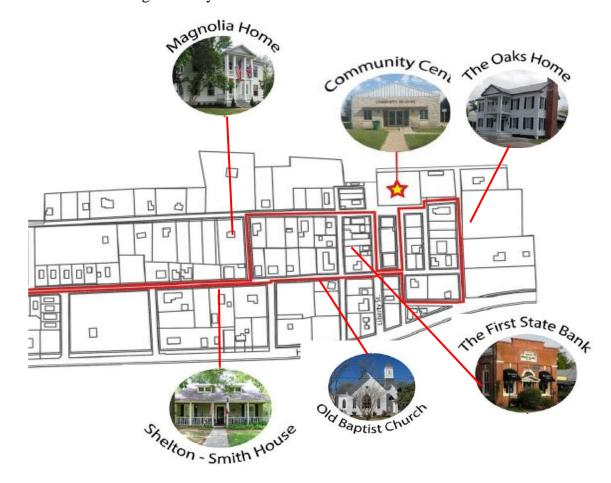






SIDEWALKS & CULTURAL TRAILS

Sidewalks need to be implemented as part of the cities land use, housing, transportation, and community facilities plans. The City lacks proper sidewalks and walking trails, particularly those connecting the downtown and retail areas to the residential areas on the north side of the City. Additionally, developing a Montgomery historic or cultural trail that connects its many historical sites to the downtown is crucial. Create as many reasons as possible for people to be involved and engaged with the City's many resources and shops. This should build upon existing festivals and events that occur throughout the year.



FUTURE PARK DESIGNS

One of the design plans proposed by the TAMU landscape architecture students is the creation of a historic park located near the downtown and historic home that builds upon the history of Montgomery. It includes gardens, water features, and flagpoles (for the six flags that are part of Texas's history). The park will provide a peaceful location for people to gather, exercise and to enjoy nature. These elements could also be incorporated into one of the existing city parks.









ECOLOGY PARK DESIGN

This proposed park concept considers the importance of protecting ecological diversity, wetlands, and reducing development into the floodplain. The Ecology Park recommends the creation of a boardwalk, multi-use trails, and a water retention lake. This will bring in visitors and encourage them to interact with the outdoors via boating, gardening, or observing nature. The design also includes a commercial district with space for retail, restaurant space, and an urban plaza.



REFERENCES

City of Montgomery. (2019b). Montgomery Police Department. Montgomery Texas. Retrieved from http://www.montgomerytexas.gov/default.aspx?name=city.pd
Fernland. (2019). Buildings. Fernland Historical Park, Montgomery Texas. Retrieved from http://www.fernland.org/

Montgomery-Fire. (2019). Montgomery County ESD #2. Montgomery Fire Department - Montgomery County ESD. Retrieved from http://www.montgomery-fire.com/ESD 2.html

Historical Marker Vagabond. (2018). Town of Montgomery Centennial Monument - Montgomery, Texas. Historical Marker Vagabond. Retrieved from https://historicalmarkervagabond.com/2018/06/29/town-of-montgomery-montgomery-montgomery-texas/

Meyer, B. (2011). Montgomery's Memory Park Continues Expansion. The Courier. Retrieved from https://www.yourconroenews.com/neighborhood/moco/news/article/Montgomery-s-Memory-Park-continues-expansion-9262404.php

Montgomery ISD. (2019). Lincoln Elementary School. Montgomery Independent School District. Retrieved from http://schools.misd.org/page/les.homepage

Patrons of Cedar Brake Park. (2014). History of Cedar Brake Park. Patrons of Cedar Brake Park. Retrieved from http://patronsofcedarbrakepark.org/History-of-Cedar-Brake-Park.html

Summer, J. (2018). Montgomery ISD Opens New Lincoln Elementary Campus. The Courier. Retrieved from https://www.yourconroenews.com/neighborhood/moco/news/article/Montgomery-ISD-opens-new-Lincoln-Elementary-campus-13141969.php

Texas Education Agency (TEA). (2018a). Texas Education Agency 2018 A-F Accountability Listing Montgomery ISD (170903). Texas Education Agency. <a href="https://rptsvr1.tea.texas.gov/cgi/sas/broker?service=marykay&debug=0&batch=N&app=PUBLIC&program=perfrept.perfmast.sas&ptype=P&level=district&search=distnum&prgopt=2018/acct/campus list.sas&namenum=170903

Texas Education Agency (TEA). (2018b). Montgomery ISD. TXschools. Retrieved from https://txschools.gov/districts/170903/overview

This page intentionally left blank.



CHAPTER 8 GOALS AND ACTIONS

IMPLEMENTATION

The items in this chapter are not just a list of 'to-dos', they are an outline for the process that requires various leaders and coordination

within the community to achieve the goals and objectives to make the community the best it can be.

The Comprehensive Plan is meant to be a 'living document' that is visited regularly. The Implementation Table specifies recommended policy changes, goals, objectives and actions, along with an annotated timeline with responsible parties involved. It also identifies potential

opportunities to finance implementation of actions or projects, outlining potential grant opportunities. Comprehensive Plans are living

documents that need ongoing evaluation and monitoring to ensure the relevance and effectiveness for the City.

PLAN MAINTENANCE

Stakeholders and those responsible for certain action items should continue to ensure that their action items are being fulfilled in order to continue to be an asset to the community's needs. The city can amend the Comprehensive Plan in order to respond to changes in conditions

or needs of the community, to improve or clarify content, or to incorporate other documents or plans. To help evaluate Montgomery's

progress, an agreed upon time frame is needed. The Implementation Table contains information regarding the suggested time frame for each

of the Action Steps, separated into four categories:

Short-term: 0 - 5 years

Medium-term: 5 - 10 years

Long-term: 10 - 20 years

Continuous ("On-going")

city.

Action Leaders

To achieve the goal of building a better Montgomery community, the following is a list of presumable action leaders corresponding to certain action items. This would help Montgomery authorities to maintain transparency and create consistency across all associated departments and organizations.

Entities are classified as follows:

MEDC: Montgomery Economic Development Corporation

CC: City Council

CS: City Staff

P&Z: Planning & Zoning Commission

MACC: Montgomery Area Chamber of Commerce

HMBA: Historical Montgomery Business Association

Action Type

The action type is classified based on the general character of the recommendation.

Term	Description
Development Regulation	Zoning, site-planning and development regulations.
Systems/Support	Expansions, adjustments, or revisions to existing tools or systems
Program/Organization	Programmatic changes, development of tools, programs or institutions.
Study/Plan	Studies, plans, evaluations, and data collection.
Financial	Funding and financing issues
Coordination	Strategizing, coordination, and communication among different agencies.

		nefra	me			ction	Item				
Land Use Actions	Short-term	Mid-term	Long-term	Development Regulation	Systems/Support	Program/Organization	Study/Plan	Financial	Coordination	Action Leaders	Funding
Goal 3.1 Encourage a cohesive and div	erse r	ange	of la	and use	es acı	ross l	Mont	gom	ery.		
Objective 3.1.1 Maintain updated curre	ent lar	d us	e ma	p and	ensur	e the	map	refl	ects e	existing lan	d uses.
Action 3.1.1.1 Expand land use categories to include categories such as open space and Mixed use.	x				√					CS	City budget.
Action 3.1.1.2 Revise current land use map to reflect these new land use categories.	X				√					CS	
Action 3.1.1.3 Ensure land use maps are updated as changes occur.	Ong	oing			V					CS	
Objective 3.1.2 Ensure zoning and dev	elopn	nent s	stand	ards al	lign						
											City budget.
Action 3.1.2.2 Update zoning map as changes occur to accurately reflect the current zoning of parcels in Montgomery.	Ong	oing		√						CS P&Z	
Action 3.1.2.3 Amend Zoning Regulations in the city code of ordinances to add civic, open space, and other new land use categories as zoning districts.	х			V						CS P&Z	

Goal 3.2 Promote Development in the	Down	ıtowr	1.										
Objective 3.2.1 Gather Support													
Action 3.2.1.1 Ensure participation from diverse individuals' representative of the community.	Ongoing				1					CS	Rural Business Investment Program; Rural Community Development		
Action 3.2.1.2 Seek partnerships with organizations and agencies that can offer aid and guidance in the planning and development of the downtown vision, such as H-GAC, or Scenic Houston.	X								√	CS P&Z MEDC	Initiative; Texas Enterprise Zone Program; Texas Leverage Fund (TLF) Tax increment financing (TIF)		
Action 3.2.1.3 Determine existing community assets that can be used to anchor growth and develop a vision unique to Montgomery and its people.	х								√	CS MEDC HMBA			
Action 3.2.1.4 Promote a downtown district by incorporating input from community members and different stakeholders.	X				√					CS P&Z			
Action 3.2.1.5 Create a downtown task force to help guide downtown revitalization efforts.										CS CC			
Objective 3.2.2 Promote Streetscaping	& Be	atific	ation	1									
Action 3.2.2.1 Incorporate streetscape guidelines into the planning process of future downtown development.		X			√					CS P&Z CC	MainStreet Program H-GAC Montgomery Area Chamber of Commerce		
Action 3.2.2.2 Prioritize the construction of sidewalks connecting different amenities in the City.	x				V					CS CC	Rural Business Investment Program; Rural Community Development		
Action 3.2.2.3 Incentivize businesses to improve the appearance of	Ong	oing				√				CC MEDC HMBA	Initiative; Texas Enterprise Zone Program; Texas Leverage Fund (TLF)		

building facades and landscaping in											Tax increment financing (TIF)
the downtown area.											
Action 3.2.2.4 Incorporate street										CS	
furniture, such as benches and chairs.	X	X						V			
Action 3.2.2.5 Incorporate murals										CS;	
and other public art that promote	Ona	oina								MACC	
Montgomery and represent the	Ong	oing		l v						MEDC	
community.											
Objective 3.2.3 Promote compact land	use p	atterr	ıs by	incent	ivizi	ng in	fill o	devel	opm	ent.	
Action 3.2.3.1 Offer an expedited the		l .								CS	
permit review process for infill										P&Z	
development proposals.											
Goal 3.3 Improve Drainage											
Action 3.3.1 Conduct a City-wide	x						V			CS	HGAC
drainage study	Λ						٧				
Action 3.3.2 Select areas where										CS	
porous pavement will help with		X								P&Z	
drainage in the urbanized areas.											
Action 3.2.3 Develop and implement										CS	
green storm-water infrastructure to										P&Z	
reduce storm-water runoff through		X		$\sqrt{}$						CC	
water conservation and retention											
practices in public spaces.											
Action 3.2.4 Create and add a										CS	
conservation overlay district to the	x									P&Z	
city's zoning map in areas located in	^			V						CC	
the floodplain/wetland											

Transportation Actions	Timofromo	Action Itams	Funding
Transportation Actions	Timeframe	Action Items	Funding

	Short-term	Mid-term	Long-term	Development Regulation	Systems/Support	Program/Organization	Study/Plan	Financial	Coordination	Action Leaders	
Goal 4.1 Provide a safe and equitable tran	spor	tatio	n net	work	for	all us	sers c	of the	Moı	ntgomery.	
Objective 4.1.1 Conduct roadway inventor	ry as	sessi	ment	and	estab	olish	main	itena	nce s	chedule.	
Action 4.1.1.1 Appoint responsibility for the maintenance schedule to a staff member.	X					1				CS	Surface Transportation Program - Transportation Enhancement Highway Safety Improvement
Action 4.1.1.2 Create an inventory of current citywide transportation conditions.		X					√			CS	Program;
Action 4.1.1.3 Hold annual workgroup meetings to keep the inventory up to date.	Ong	goin	g						√	CS	
Objective 4.1.2 Evaluate speed limits acro	ss th	e cit	y to	serve	vari	ous ı	ısers	and	diffe	rent modes	
Action 4.1.2.1 Retain professionals to conduct necessary studies to assess the speed limits and traffic calming techniques along SH 105 and FM 149	X						1			CS	Highway Safety Improvement Program; Surface Transportation Program - Transportation Enhancement;
Action 4.1.2.2 Coordinate with city police department, city engineer, and Public Works to evaluate traffic speeds on local streets and use traffic calming techniques to improve safety.										CS	Transportation, Community & System Preservation.
Action 4.1.2.3 Coordinate with state and regional agencies to perform changes needed.	X								√	CS	

Objective 4.1.3 Incorporate traffic calmin	ıg me	easur	es alc	ong s	necit	fic m	aior	corri	dors	and inters	sections.
Action 4.1.3.1 Identify high crash locations.	X				Peen		√ √			CS	Highway Safety Improvement Program;
Action 4.1.3.2 Retain professionals to study the feasibility and perform necessary studies and design for different traffic calming elements.	X					1				CS	Surface Transportation Program - Transportation Enhancement; Pedestrian and Bicycle Safety Program;
Action 4.1.3.3 Create traffic calming devices to reduce speeds and increase safety on SH 105 around the high school.	X					V				CS	Public Lands Highways; Transportation Planning Capacity Building Program (TPCB)
Objective 4.1.4 Improve the existing local	ıl stre	et co	nditi	ons.							
Action 4.1.4.1 Organize a local task force focused on transportation-related matters.	On	goin	g			√				CS P&Z CC	Transportation Planning Capacity Building Program (TPCB); Transportation Infrastructure
Action 4.1.4.2 Maintain an annual inventory of mobility and accessibility issues and prioritize them.	x						1			CS	Finance and Innovation Act.
Action 4.1.4.3 Fix intersection at SH 105, Prairie St and John A. Butler St.	X					V				CS	
Objective 4.1.5 Improve access managem	nent o	on ma	ajor s	treet	s.						
Action 4.1.5.1 Retain professionals to conduct access management studies on SH105, and HWY 149.		x				√				CS	Public Lands Highways; Highway Safety Improvement Program;
Action 4.1.5.2 Perform access management improvements on SH105, and HWY 149		X				V				CS	Transportation Planning Capacity Building Program (TPCB).
Objective 4.1.6 Improve transportation de	esign	guid	leline	s.							
Action 4.1.6.1 Conduct research on existing grants, resources and partnerships that can assist in the	X							√		CS	City budget; Transportation Planning Capacity Building Program (TPCB);

development of transportation design guidelines.											Rural Transit Assistance Program (5311b3);
Action 4.1.6.2 Appoint staff to apply for grants, and memberships applicable to design guidelines.	x							V		P&Z CC	Transportation, Community & System Preservation.
Action 4.1.6.3 Retain professionals to create transportation design guidelines specific to the city of Montgomery.		X					√			CS	
Action 4.1.6.4 Implement and maintain transportation design guidelines.	On	goin	3			$\sqrt{}$				CS	
Goal 4.2 Promote alternative transportation	n mo	odes.									
Objective 4.2.1 Develop an active transpo	rtatio	on sy	stem	plar	n for	walk	ing,	bikin	g, a	nd golf car	rts.
Action 4.2.1.1 Identify local individuals and groups to serve as champions for active transportation.	X						V			CS	Pedestrian and Bicycle Safety Program; Bicycle Friendly Community
Action 4.2.1.2 Identify agencies and funding sources in support of active transportation at the national, state and regional level.	X						V			CS	(BFC) Program; Veterans Transportation and Community Living Initiative Grant Program;
Action 4.2.1.3 Discern destinations where people have a desire to access by walking, biking, and golf carts such as parks, economic centers, among others.		X					√			CS	Transportation Infrastructure Finance and Innovation Act; Surface Transportation Program - Transportation Enhancement;
Action 4.2.1.4 Establish a bicycle and pedestrian network master plan that identifies the existing sidewalk locations and conditions, as well as potential shared-use lanes and paths.			x				√			CS	Transportation, Community & System Preservation; Safe Routes to Schools-Infrastructure (SRTS) Program; Transportation Alternatives Set-
Action 4.2.1.5 Continue revising thoroughfare plan based on public meeting feedback.	On	goin	3		1					CS	Aside (TA) Program.
Objective 4.2.2 Improve existing sidewall	con	ditio	ns.								

Action 4.2.2.1 Conduct pedestrian infrastructure inventory assessment. Action 4.2.2.2 Apply for grants and memberships applicable to the design, construction, and maintenance of sidewalks.	x x						√ √			CS CS	Pedestrian and Bicycle Safety Program; Walk Friendly Community (WFC); Transportation Investments Generating Economic Recovery (TIGER);
Action 4.2.2.3 Prioritize improvements needed along existing roads, taking into consideration routes to school, existing infrastructure, desired paths, economic development and considerations specific to Montgomery.	x						√			CS	Public Lands Highways; Transportation Infrastructure Finance and Innovation Act; Safe Routes to School.
Objective 4.2.3 Improve transit service.											
Action 4.2.4.1 Encourage regional transit providers to include Montgomery in transit routes.	On	going	7		√					CS	Veterans Transportation and Community Living Initiative Grant Program;
Action 4.2.4.2 Identify options for medical transit service for non-emergency trips to health providers.			X			V				CS	Grants For Transportation of Veterans in Highly Rural Areas; Transportation for Elderly Persons
Action 4.2.4.3 Establish partnerships with local and regional groups concerned with improving conditions for the elderly and people with disabilities.	On	going	5			V				CS	and Persons with Disabilities; Transportation, Community & System Preservation.
Objective 4.2.4 Collaborate with regional	auth	oritie	es to	deve	lop a	ı long	g-teri	n fui	nctio	nal networ	k system.
Action 4.2.4.1 Identify coalitions and partnerships to provide resources to improve transportation network conditions.	On	going	5						V	CS P&Z	Public Lands Highways; TxDot H-GAC
Action 4.2.4.2 Monitor transportation needs by assessing population growth.	On	going	5				√			CS	

Action 4.2.4.3 Establish partnerships					CS	
with neighboring cities to assess	Ongoing				P&Z	
common needs and potential solutions.						

	Tim	efrar	ne	Actio	n Iter	ns							
Housing Actions	Short-term	Mid-term	Long-term	Development Regulation	Systems/Support	Program/Organization	Study/Plan	Financial	Coordination	Action Leaders	Funding		
Goal 5.1: Expand housing choices for	all M	ontg	ome	ry resid	ents.								
Objective 5.1.1 Promote flexible and inclusive housing options throughout the city.													
Action 5.1.1.1 Conduct a Housing Needs Assessment to determine current housing needs, as well as project future housing needs.	x						√			CS	City budget; Rural Community Development Initiative.		
	Ong	oing						$\sqrt{}$	$\sqrt{}$	CS			
Action 5.1.1.2 Expedite permit review process for mixed density housing developments.	Ong	oing		√						CS			
Action 5.1.1.3 Allow for mixed use housing.	X			√						CC P&Z			
Action 5.1.1.4 Conduct outreach to connect residents with available federal and state financial resources that assist homeowners, renters, and developers in rural areas.	Ong	oing	,					√	√	CC			

Objective 5.1.2 Encourage housing in	proxi	mitv	to pi	ublic a	menit	ies s	ervin	g res	iden	ts of Mon	tgomery.	
Action 5.1.2.1 Regularly update current land use and zoning maps to include civic space and parks or open spaces.	Ongoing			√					CS	City budget; Rural Community Development Initiative.		
Action 5.1.2.2 Waive permit review fees for equitable housing proposals accessible to public amenities.	Ong	Ongoing		V						CS		
Action 5.1.2.3 Consider applying for the Rural Community Development Initiative Grant to fund future projects that enhance the housing, community facilities, or economic development of Montgomery.		X						√	√	CS		
Goal 5.2 Improve resilience of current and future housing stock.												
Objective 5.2.1 Establish minimum safe building standards for areas in the floodplain.												
Action 5.2.1.1 Research best practices for minimum safe building standards in special flood hazard areas.	x			V						CS	City budget.	
Action 5.2.1.2 Amend the city code of ordinances to establish minimum requirements for residential construction within special flood hazard areas, as defined by FEMA.				1						CS P&Z		
Objective 5.2.2 Encourage building of	fnew	hous	ing t	ınits av	vay fi	om f	lood	plain				
Action 5.2.2.1 Research building code and design standard best practices employed by other cities to increase homeowner safety.	x			√						CS	City budget.	
Action 5.2.2.3 Adopt FEMA's most updated floodplain map and align	X			1						CS P&Z		

new building codes and design standards with these boundaries.													
Economic Development Actions	Til Short-term	mefra Mid-term	me Long-term	Development Regulation	Systems/Support	n Program/Organization	Item Study/Plan	Financial	Coordination	Action			
	<u> </u>	• 1				n				Leaders	Funding		
Goal 6.1 Develop a resilient economy for residents of the city.													
Objective 6.1.1 Create more jobs for residents of Montgomery by attracting more employers.													
Action 6.1.1.1 Continue partnerships with local financial institutions to promote the opening of more businesses in the city.	On	Ongoing							1	MEDC	Self Sufficiency Fund; Rural Community Development Initiative.		
Action 6.1.1.2 Expand Business Retention & expansion program to better accommodate local needs.		x				1				MEDC			
Action 6.1.1.3 Promote Business Retention & expansion program among local citizens by employing social media, radio, and other communication means.		X				√				MEDC CS			
Objective 6.2.1 Develop and support a	skille	ed an	d cor	npetiti	ve w	orkfo	orce.						
Action 6.2.1.1 Collaborate with neighboring cities, H-GAC, and state level agencies and organizations to provide workshops to job seekers.	On	Ongoing							1	MEDC	Texas Workforce Commission's Skill Development Program;		

Action 6.2.1.2 Continue to work with Texas Workforce Solutions to identify job training opportunities. Objective 6.2.2 Create and promote new		going		develo	nme	nt pro	ogra	ms	√	MEDC	Texas Workforce Commission (TWC) Skills for Small Business program.		
Action 6.2.2.1 Provide a high quality of professional programs such as auto mechanic training and people can get a certificate when they finish the required courses.	x			develo		√	gra			MEDC			
Objective 6.2.3 Connect young people to job opportunities.													
Action 6.2.3.1 Seek partnerships with businesses and individuals to create networking and career finding opportunities such as local career fairs, seminars, workshops, and other events.	On	going	5						√	CS MEDC	Texas Workforce Commission's Skill Development Program; Texas Workforce Commission (TWC) Skills for Small Business program.		
Action 6.2.3.2 Advocate for networking opportunities that connect employers and local citizens.		x				√				MEDC CS			
Action 6.2.3.3 Promote business owners to participate in career fairs and other local opportunities.	On	going	5			V				MEDC CS			
Action 6.2.3.4 Promote High School students to participate in activities related to job finding and collaborate with local schools to help promote such events.	On	going	7			1				MEDC CS			
Action 6.2.3.5 Assist career finding opportunities such as local career fairs, seminars, workshops, and other events by allowing the use of existing local facilities and resources.	On	going	5			V				MEDC CS			
Goal 6.2 Support existing Economic As	sets												

Action 6.2.1.1 Start a business	es.	l							MEDC	Business & Industry Program;
recognition program to highlight									MACC	Product Development and Small
places that represent city values and	x								I'm ree	Business Incubator Fund;
have positive economic and cultural										Rural Business Investment
impacts in the city.										Program;
Action 6.2.1.2 Encourage city									CC	Rural Community Development
departments to purchase and contract	On	goin	g							Initiative;
with local businesses.										Texas Enterprise Fund.
Action 6.2.1.3 Provide tax incentives							,		MEDC	
to women-owned and historically	On	goin	g							
underutilized businesses.									~~	<u>_</u>
Action 6.2.1.4 Promote local vendors	On	goin	g	$\sqrt{}$					CC	
and producers at local events.									MEDC	
Action 6.2.1.5 Encourage local	0	•	_						MEDC	
businesses to engage, participate and assist in local events	On,	goin	g	, V					MACC	
Objective 6.2.2 Establish a community-	base	d vis	ion f	or dov	ntov	vn.				
Action 6.2.2.1 Create a downtown					\				CC	Rural Business Investment
task force to help guide downtown	X								CS	Program;
revitalization efforts.										Rural Community Development
Action 6.2.2.2 Ensure participation								,	CS	Initiative;
from divarge individuals	On	goin	g							Texas Enterprise Zone Program;
										Texas Leverage Fund (TLF)
representative of the community.		1			-					
representative of the community. Action 6.2.2.3 Seek partnerships with									CS	
representative of the community. Action 6.2.2.3 Seek partnerships with organizations and agencies that can									CS MEDC	
representative of the community. Action 6.2.2.3 Seek partnerships with organizations and agencies that can offer aid and guidance in the planning	X							√		
from diverse individuals representative of the community. Action 6.2.2.3 Seek partnerships with organizations and agencies that can offer aid and guidance in the planning and development of the downtown	X							√		
representative of the community. Action 6.2.2.3 Seek partnerships with organizations and agencies that can offer aid and guidance in the planning and development of the downtown vision, such as H-GAC, or Scenic	X							V		
representative of the community. Action 6.2.2.3 Seek partnerships with organizations and agencies that can offer aid and guidance in the planning	х							V		

anchor growth and develop a vision unique to Montgomery and its people. Action 6.2.2.5 Conduct a market analysis to help develop a realistic vision. Action 6.2.2.6 Draft a community-based vision for downtown that represents the values of the community, promotes the city and guide future efforts. Action 6.2.2.7 Create a plan to strategize steps towards the realization of the downtown vision. Objective 6.2.3 Create and implement design standards for development in the downtown area. Action 6.2.3.1 Create a Downtown Zoning Overlay that encompasses the area delineated as downtown by the community. Action 6.2.3.2 Identify funding sources to be accessed and used for the planning, development, and implementation of the design standards. Action 6.2.3.3 Seek organizations and agencies that could provide assistance or guidance in the development of design guidelines. Action 6.2.3.4 Create design guidelines. Action 6.2.3.5 Reach different members of the community and Ongoing CS CS CS CC Rural Business Investment Program; Rural Community Development Initiative; Texas Enterprise Zone Program; Texas Capital Funds (Rural); Texas Leverage Fund (TLF).												
Action 6.2.2.5 Conduct a market analysis to help develop a realistic vision. Action 6.2.2.6 Draft a community-based vision for downtown that represents the values of the community, promotes the city and guide future efforts. Action 6.2.2.7 Create a plan to strategize steps towards the realization of the downtown vision. Objective 6.2.3 Create and implement design standards for development in the downtown area. Action 6.2.3.1 Create a Downtown Zoning Overlay that encompasses the area delineated as downtown by the community. Action 6.2.3.2 Identify funding sources to be accessed and used for the planning, development, and implementation of the design standards. Action 6.2.3.3 Seck organizations and agencies that could provide assistance or guidance in the development of design guidelines. Action 6.2.3.4 Create design guidelines. Action 6.2.3.5 Reach different Action 6.2.3.5 Reach different Action 6.2.3.5 Reach different Action 6.2.3.5 Reach different CCC P&Z CCC P&Z CCC P&Z CCC Rural Business Investment Program; Rural Community Development Initiative; Texas Enterprise Zone Program; Texas Capital Funds (Rural); Texas Leverage Fund (TLF).	1											
analysis to help develop a realistic vision. Action 6.2.2.6 Draft a community-based vision for downtown that represents the values of the community, promotes the city and guide future efforts. Action 6.2.2.7 Create a plan to strategize steps towards the realization of the downtown vision. Objective 6.2.3 Create and implement design standards for development in the downtown area. Action 6.2.3.1 Create a Downtown Zoning Overlay that encompasses the area delineated as downtown by the community. Action 6.2.3.2 Identify funding sources to be accessed and used for the planning, development, and implementation of the design standards. Action 6.2.3.3 Seek organizations and agencies that could provide assistance or guidance in the development of design guidelines. Action 6.2.3.4 Create design guidelines that improve the area and reflect the community-based vision for downtown. Action 6.2.3.5 Reach different												
vision. Action 6.2.2.6 Draft a community-based vision for downtown that represents the values of the community, promotes the city and guide future efforts. Action 6.2.2.7 Create a plan to strategize steps towards the realization of the downtown vision. Objective 6.2.3 Create and implement design standards for development in the downtown area. Action 6.2.3.1 Create a Downtown Zoning Overlay that encompasses the area delineated as downtown by the community. Action 6.2.3.2 Identify funding sources to be accessed and used for the planning, development, and implementation of the design standards. Action 6.2.3.3 Seek organizations and agencies that could provide assistance or guidance in the development of design guidelines. Action 6.2.3.4 Create design guidelines. Action 6.2.3.5 Reach different Action 6.2.3.7 Seech different											CS	
Action 6.2.2.6 Draft a community-based vision for downtown that represents the values of the community, promotes the city and guide future efforts. Action 6.2.2.7 Create a plan to strategize steps towards the realization of the downtown vision. Objective 6.2.3 Create and implement design standards for development in the downtown area. Action 6.2.3.1 Create a Downtown Zoning Overlay that encompasses the area delineated as downtown by the community. Action 6.2.3.2 Identify funding sources to be accessed and used for the planning, development, and implementation of the design standards. Ongoing Ongoing Ongoing Ongoing Ongoing Ongoing Ongoing Ongoing Ongoing Occ P&Z Economic Impact Initiative Grants; Rural Business Investment Program; Rural Community Development Initiative; Texas Enterprise Zone Program; Texas Capital Funds (Rural); Texas Leverage Fund (TLF). **Action 6.2.3.3 Seek organizations and agencies that could provide assistance or guidance in the development of design guidelines. Action 6.2.3.4 Create design guidelines that improve the area and reflect the community-based vision for downtown. Action 6.2.3.5 Reach different	analysis to help develop a realistic		X									
based vision for downtown that represents the values of the community, promotes the city and guide future efforts. Action 6.2.2.7 Create a plan to strategize steps towards the realization of the downtown vision. Objective 6.2.3 Create and implement design standards for development in the downtown area. Action 6.2.3.1 Create a Downtown Zoning Overlay that encompasses the area delineated as downtown by the community. Action 6.2.3.2 Identify funding sources to be accessed and used for the planning, development, and implementation of the design standards. Action 6.2.3.3 Seek organizations and agencies that could provide assistance or guidance in the development of design guidelines. Action 6.2.3.4 Create design guidelines. Action 6.2.3.5 Reach different	vision.											
represents the values of the community, promotes the city and guide future efforts. Action 6.2.2.7 Create a plan to strategize steps towards the realization of the downtown vision. Objective 6.2.3 Create and implement design standards for development in the downtown area. Action 6.2.3.1 Create a Downtown Zoning Overlay that encompasses the area delineated as downtown by the community. Action 6.2.3.2 Identify funding sources to be accessed and used for the planning, development, and implementation of the design standards. Action 6.2.3.3 Seek organizations and agencies that could provide assistance or guidance in the development of design guidelines. Action 6.2.3.4 Create design guidelines. Action 6.2.3.5 Reach different x												
community, promotes the city and guide future efforts. Action 6.2.2.7 Create a plan to strategize steps towards the realization of the downtown vision. Objective 6.2.3 Create and implement design standards for development in the downtown area. Action 6.2.3.1 Create a Downtown Zoning Overlay that encompasses the area delineated as downtown by the community. Action 6.2.3.2 Identify funding sources to be accessed and used for the planning, development, and implementation of the design standards. Action 6.2.3.3 Seek organizations and agencies that could provide assistance or guidance in the development of design guidelines that improve the area and reflect the community-based vision for downtown. Action 6.2.3.5 Reach different	based vision for downtown that										P&Z	
guide future efforts. Action 6.2.2.7 Create a plan to strategize steps towards the realization of the downtown vision. Objective 6.2.3 Create and implement design standards for development in the downtown area. Action 6.2.3.1 Create a Downtown Zoning Overlay that encompasses the area delineated as downtown by the community. Action 6.2.3.2 Identify funding sources to be accessed and used for the planning, development, and implementation of the design standards. Action 6.2.3.3 Seek organizations and agencies that could provide assistance or guidance in the development of design guidelines. Action 6.2.3.4 Create design guidelines that improve the area and reflect the community-based vision for downtown. Action 6.2.3.5 Reach different	represents the values of the		X									
Action 6.2.2.7 Create a plan to strategize steps towards the realization of the downtown vision. Objective 6.2.3 Create and implement design standards for development in the downtown area. Action 6.2.3.1 Create a Downtown Zoning Overlay that encompasses the area delineated as downtown by the community. Action 6.2.3.2 Identify funding sources to be accessed and used for the planning, development, and implementation of the design standards. Action 6.2.3.3 Seek organizations and agencies that could provide assistance or guidance in the development of design guidelines. Action 6.2.3.4 Create design guidelines that improve the area and reflect the community-based vision for downtown. Action 6.2.3.5 Reach different	community, promotes the city and											
strategize steps towards the realization of the downtown vision. Objective 6.2.3 Create and implement design standards for development in the downtown area. Action 6.2.3.1 Create a Downtown Zoning Overlay that encompasses the area delineated as downtown by the community. Action 6.2.3.2 Identify funding sources to be accessed and used for the planning, development, and implementation of the design standards. Action 6.2.3.3 Seek organizations and agencies that could provide assistance or guidance in the development of design guidelines. Action 6.2.3.4 Create design guidelines that improve the area and reflect the community-based vision for downtown. Action 6.2.3.5 Reach different	guide future efforts.											
of the downtown vision. Objective 6.2.3 Create and implement design standards for development in the downtown area. Action 6.2.3.1 Create a Downtown Zoning Overlay that encompasses the area delineated as downtown by the community. Action 6.2.3.2 Identify funding sources to be accessed and used for the planning, development, and implementation of the design standards. Action 6.2.3.3 Seek organizations and agencies that could provide assistance or guidance in the development of design guidelines. Action 6.2.3.4 Create design guidelines. Action 6.2.3.5 Reach different Objective 6.2.3 Create and implement design standards for development in the downtown area. P&Z Economic Impact Initiative Grants; Rural Business Investment Program; Rural Community Development Initiative; Texas Enterprise Zone Program; Texas Capital Funds (Rural); Texas Leverage Fund (TLF). **CS** MEDC** CS** MEDC** CS** CS** CS** CS** CS** CS* CS*	Action 6.2.2.7 Create a plan to										CC	
Objective 6.2.3 Create and implement design standards for development in the downtown area. Action 6.2.3.1 Create a Downtown Zoning Overlay that encompasses the area delineated as downtown by the community. Action 6.2.3.2 Identify funding sources to be accessed and used for the planning, development, and implementation of the design standards. Action 6.2.3.3 Seek organizations and agencies that could provide assistance or guidance in the development of design guidelines. Action 6.2.3.4 Create design guidelines. Action 6.2.3.5 Reach different Objective 6.2.3 Create and implement in the downtown area. P&Z CC Rural Business Investment Program; Rural Community Development Initiative; Texas Enterprise Zone Program; Texas Capital Funds (Rural); Texas Leverage Fund (TLF).	strategize steps towards the realization		X								P&Z	
Action 6.2.3.1 Create a Downtown Zoning Overlay that encompasses the area delineated as downtown by the community. Action 6.2.3.2 Identify funding sources to be accessed and used for the planning, development, and implementation of the design standards. Action 6.2.3.3 Seek organizations and agencies that could provide assistance or guidance in the development of design guidelines. Action 6.2.3.4 Create design guidelines. Action 6.2.3.5 Reach different Action 6.2.3.5 Reach different Action 6.2.3.5 Reach different Action 6.2.3.7 Reach different Action 6.2.3.8 Create a Downtown by the community provide and agencies that could provide assistance or guidance in the development of design guidelines. Action 6.2.3.7 Reach different Action 6.2.3.8 Reach different Action 6.2.3.8 Reach different Action 6.2.3.5 Reach different Action 6.2.3.5 Reach different	of the downtown vision.											
Zoning Overlay that encompasses the area delineated as downtown by the community. Action 6.2.3.2 Identify funding sources to be accessed and used for the planning, development, and implementation of the design standards. Action 6.2.3.3 Seek organizations and agencies that could provide assistance or guidance in the development of design guidelines. Action 6.2.3.4 Create design guidelines. Action 6.2.3.5 Reach different Action 6.2.3.5 Reach different Action 6.2.3.5 Reach different Action 6.2.3.5 Reach different CC Rural Business Investment Program; Rural Community Development Initiative; Texas Enterprise Zone Program; Texas Capital Funds (Rural); Texas Leverage Fund (TLF). CS CS CS CS CS CS CS CS CS C	Objective 6.2.3 Create and implement d	esigi	ı stan	dard	ls for d	evel	opme	nt in	the	dowi	ntown area.	
Zoning Overlay that encompasses the area delineated as downtown by the community. Action 6.2.3.2 Identify funding sources to be accessed and used for the planning, development, and implementation of the design standards. Action 6.2.3.3 Seek organizations and agencies that could provide assistance or guidance in the development of design guidelines. Action 6.2.3.4 Create design guidelines. Action 6.2.3.5 Reach different Action 6.2.3.6 Reach different Action 6.2.3.6 Reach different Action 6.2.3.7 Reach different Action 6.2.3.8 Reach different Action 6.2.3.9 Reach different	Action 6.2.3.1 Create a Downtown										P&Z	Economic Impact Initiative Grants;
area delineated as downtown by the community. Action 6.2.3.2 Identify funding sources to be accessed and used for the planning, development, and implementation of the design standards. Action 6.2.3.3 Seek organizations and agencies that could provide assistance or guidance in the development of design guidelines. Action 6.2.3.4 Create design guidelines that improve the area and reflect the community-based vision for downtown. Action 6.2.3.5 Reach different	Zoning Overlay that encompasses the				. 1						CC	
Community.		X			V							Program;
Action 6.2.3.2 Identify funding sources to be accessed and used for the planning, development, and implementation of the design standards. Action 6.2.3.3 Seek organizations and agencies that could provide assistance or guidance in the development of design guidelines. Action 6.2.3.4 Create design guidelines that improve the area and reflect the community-based vision for downtown. Action 6.2.3.5 Reach different MEDC CS MEDC CS MEDC CS	1											
sources to be accessed and used for the planning, development, and implementation of the design standards. Action 6.2.3.3 Seek organizations and agencies that could provide assistance or guidance in the development of design guidelines. Action 6.2.3.4 Create design guidelines that improve the area and reflect the community-based vision for downtown. Action 6.2.3.5 Reach different CS Texas Enterprise Zone Program; Texas Capital Funds (Rural); Texas Leverage Fund (TLF). Ongoing Ongoing CS CS CS CS CS CS CS CS CS C	Action 6.2.3.2 Identify funding										MEDC	
implementation of the design standards. Action 6.2.3.3 Seek organizations and agencies that could provide assistance or guidance in the development of design guidelines. Action 6.2.3.4 Create design guidelines that improve the area and reflect the community-based vision for downtown. Action 6.2.3.5 Reach different Texas Leverage Fund (TLF). CS CS CS CS CS CS CS CS											CS	Texas Enterprise Zone Program;
standards. Action 6.2.3.3 Seek organizations and agencies that could provide assistance or guidance in the development of design guidelines. Action 6.2.3.4 Create design guidelines that improve the area and reflect the community-based vision for downtown. Action 6.2.3.5 Reach different Ongoing Ongoing CS CS CS	the planning, development, and	On	going	5					$\sqrt{}$			Texas Capital Funds (Rural);
Action 6.2.3.3 Seek organizations and agencies that could provide assistance or guidance in the development of design guidelines. Action 6.2.3.4 Create design guidelines that improve the area and reflect the community-based vision for downtown. Action 6.2.3.5 Reach different Ongoing Ongoing CS CS CS		,										Texas Leverage Fund (TLF).
agencies that could provide assistance or guidance in the development of design guidelines. Action 6.2.3.4 Create design guidelines that improve the area and reflect the community-based vision for downtown. Action 6.2.3.5 Reach different Ongoing CS CS CS CS CS	standards.											
agencies that could provide assistance or guidance in the development of design guidelines. Action 6.2.3.4 Create design guidelines that improve the area and reflect the community-based vision for downtown. Action 6.2.3.5 Reach different Ongoing CS CS CS CS CS	Action 6.2.3.3 Seek organizations and										MEDC	
or guidance in the development of design guidelines. Action 6.2.3.4 Create design guidelines that improve the area and reflect the community-based vision for downtown. Action 6.2.3.5 Reach different CS		0	:							اءا	CS	
Action 6.2.3.4 Create design guidelines that improve the area and reflect the community-based vision for downtown. Action 6.2.3.5 Reach different CS CS CS	or guidance in the development of	On	going	5						·V		
guidelines that improve the area and reflect the community-based vision for downtown. Action 6.2.3.5 Reach different												
reflect the community-based vision for downtown. Action 6.2.3.5 Reach different											CS	
reflect the community-based vision for downtown. Action 6.2.3.5 Reach different	guidelines that improve the area and							1				
downtown. Action 6.2.3.5 Reach different CS		X						·V				
	<u> </u>											
	Action 6.2.3.5 Reach different										CS	
	members of the community and	On	going	<u>, </u>							MEDC	
stakeholders to ensure the downtown												

1 0 1 1 1 1 1					1	1	1		ı	<u></u>
plan reflects the values and ideals of										
the community.		1								
Action 6.2.3.6 Adopt design	X								P&Z	
guidelines appropriate for the area.	Λ			'					CC	
Objective 6.2.4 Improve conditions in E) own	itowr	ı Mo	ntgom	ery.					
Action 6.2.4.1 Identify streetscape									CC	Economic Impact Initiative Grants;
guidelines that could be beneficial for		X							CS	Rural Business Investment
use in Montgomery.									P&Z	Program;
Action 6.1.4.2 Incorporate streetscape									CS	Rural Community Development
guidelines into the planning process of		X							MEDC	Initiative;
future downtown development.										Texas Enterprise Zone Program;
Action 6.1.4.3 Prioritize the									CS	Texas Capital Funds (Rural);
construction of sidewalks connecting	X									Texas Leverage Fund (TLF).
the different amenities of Downtown.										
Action 6.2.4.4 Incentivize businesses									CC	
to improve the appearance of building								.,	MEDC	
facades and landscaping in the	On,	going	5					V		
downtown area.										
Action 6.2.4.5 Incorporate street						V			CS	
furniture, such as benches and chairs.	X					Ŋ				
Action 6.2.4.6 Incorporate murals and									CS	
other public art that promote	0	:				2/			MEDC	
Montgomery and represent the	On,	going	3			V			MACC	
community.										

	Tin	nefra	me		Ac	ction	Item	.S					
Community Facility Actions	Short-term	Mid-term	Long-term	Development Regulation	Systems/Support	Program/Organization	Study/Plan	Financial	Coordination	Action Leaders	Funding		
Goal 7.1: Provide equitable access to co	ommı	ınity	serv	ices an	nd fac	cilitie	es.				<u> </u>		
Objective 7.1.1 Ensure there is sufficient police and fire protection for current residents													
Action 7.1.1.1 Routinely monitor necessary increases in staff and/or related resources, such as police cars to meet the needs of residents.			x			√				CC; CS	Rural Business Investment Program; Rural Community Development Initiative; Texas Enterprise Zone Program; Texas Leverage Fund (TLF)		
Objective 7.1.2 Define standards for ad Municipal departments, Police protection													
Objective 7.1.3 Ensure there is a proper sewer systems, fire station, etc.	r loca	tion,	desi	gn, and	d mai	inten	ance	of go	overn	ment infras	structure system including: water and		
Action 7.1.3.1 Routinely check the government infrastructure system and ensure they are prepared to deal with emergency cases.			X		1					CC; CS	City Budget TWDB		

Action 7.1.3.2 Conduct regular inspections and street sweeping to minimize pollutants and waste entering stormwater drainage system. Action 7.1.3.3 Consider establishing additional impact fees for city parks, Parking, and community facilities to		x	х			√ √				CC; CS				
accommodate the additional demand GOAL 7.2 Ensure public facilities are s	safe a	and et	fficie	nt.										
Objective 7.2.1 Assess all public facilities to ensure they are safe, structurally sound, and available for use or rental.														
Action 7.2.1.1 Inspect all municipally owned structures to ensure structural stability and safety for users every month.			x			1				CC; CS	City Budget			
Objective 7.2.2 Provide for sufficient public facilities and service capacity to support land use buildout.														
Action 7.2.2.1 Improve existing public facilities and update public facilities according to the community's needs every three years.	ON-	-GOI	NG			1				CC; CS	City Budget			
Action 7.2.2.2 Improve access to parks and facilities	ON-	-GOI	NG			1				CC; CS	Rural Community Development Initiative; City Budget			
Action 7.2.2.3 Work with Montgomery ISD to gain access to Sport facilities	x								1	CC; CS	Texas A&M Law School might be able to provide legal help if needed.			
Action 7.2.2.4 Create a Historic Walk, Hiking Paths, Trail System		X		√		V	V			CC; CS; MEDC;	Rural Business Investment Program; Rural Community Development Initiative; City Budget			

Goal 7.3 Promote use community facilities as community gathering places for events and trainings											
Objective 7.3.1 Create a community center to provide a meeting place and educational area for residents.											
Action 7.3.1.1 Renovate the Montgomery Community Building		x						√			Rural Business Investment Program; Rural Community Development Initiative; City Budget
Action 7.3.1.1 Provide space for community activities such as vocational programs, holiday activities, etc.	х					V				CC; CS; P&Z	
Action 7.3.1.2 Provide information to community residents through the city government website, newspapers, etc.	x					V				CC; CS	
Goal 7.4 Signage and Wayfinding											
Action 7.4.1.1 Create a gateway to the city and the historical downtown	x					1				MEDC, CC, CS, MCOC	Rural Business Investment Program; Rural Community Development Initiative; City Budget Main street American
Action 7.4.1.2 Create Wayfinding for parking	x					V				MEDC, CC, CS, MCOC	

This page intentionally left blank.



2020 COMPREHENSIVE PLAN FUNDING GUIDE

Many funding sources, both internal and external, are available to help Montgomery accomplish its goals. Internal resources refer to taxes and fees to support the action item. External resources are numerous and may also include public-private partnerships with external partners such as developers. The Funding column in the Action Tasks table provides suggestions for funding sources or grants for each of the action items

LAND USE

Industrial Revenue Bonds

Grantor: Texas Economic Development Division

Purpose: provide a source of tax-exempt or taxable bond finance for projects involving significant private activity that promote new and existing businesses, encourage employment, and expand the tax base of a community.

Eligibility: Industrial Development Corporations (IDCs) or equivalent bodies

Limitations: Rolling application period.

More information: https://gov.texas.gov/business/page/industrial-revenue-bonds

Tax Increment Financing (TIF) or Tax Increment Reinvestment Zone (TIRZ)

Grantor: City; County

Purpose: A TIRZ can construct needed public infrastructure in areas with little development or lacking adequate development to attract businesses; encourage development, thereby increasing property values and long-term property tax collections; and reduce the cost of private development by providing reimbursement for eligible public improvements.

Eligible Public Costs: Publicly owned infrastructure within public rights-of-way; Public transit stations and right-of-way; Public school construction; Public beautification (lighting, streetscape, landscaping, etc); Public parking structures; Municipal building construction; Other public buildings (e.g. police, fire stations); Land/building acquisition by a public body; Interest costs on public financing obligations; Site preparation, demolition, cleanup of publicly owned land; TIF administration costs; Planning, engineering, and other redevelopment-related "soft costs"; Cost of remediation of conditions that contaminate public land or buildings; Cost of preservation of facade of public buildings.

Eligible Private Costs: Rehab of existing buildings; Private design, planning, architecture, or engineering costs; Demolition, site prep, cleanup of privately owned land; Development costs can be covered by the agreement, but are subject to clawback provisions; Cost of remediation of conditions that contaminate private land or buildings; Cost of preservation of facade of private buildings.

Funding Limitations: A base value is determined by the existing taxable value of real property within the TIRZ at the time the TIRZ is created. The taxing entities (i.e. the city, county and school district) continue to receive the base year value of the property taxes throughout the life of the 30-year zone. The increment, the portion of the incremental increase in real property tax revenue above the base year resulting from increases in taxable value of property, is captured for the TIRZ.

Qualified Types of Projects: Commercial; Industrial

Financing Options: TIF Revenue Notes; Pay As You Go; Loans

More Info: https://comptroller.texas.gov/economy/local/ch311/faq.php

TRANSPORTATION

Better Utilizing Investments to Leverage Development (BUILD) Transportation Grants Program (formerly TIGER)

Grantor: Department of Transportation

Purpose: Provides funds for investments in transportation infrastructure, including transit. This program will give special consideration to projects which emphasize improved access to reliable, safe, and affordable transportation for communities in rural areas, such as projects that improve Infrastructure condition, address public health and safety, promote regional connectivity or facilitate economic growth or competitiveness

Eligibility: State, local, and tribal governments, including U.S. territories, transit agencies, port authorities, metropolitan planning organizations (MPOs), and other political subdivisions of State or local governments.

Funding limitations: \$1000,000/\$25,000,000

More information: https://ops.fhwa.dot.gov/Freight/infrastructure/tiger/

Capital Investment Grants (CIG) Program

Grantor: Federal Transit Administration

Purpose: Provides funding for fixed guideway investments such as new and expanded rapid rail, commuter rail, light rail, streetcars, bus rapid transit, and ferries, as well as corridor-based bus rapid transit investments that emulate the features of rail.

Eligibility: State and local government agencies, including transit agencies.

Limitations: 2,3 Billion Appropriated annually.CIG funding provides a portion of the total project cost that includes the cost of project development, engineering, and construction. Maximum CIG share allowed in law for New Starts 60%, & Small Starts and Core Capacity 80%.

More Information: https://www.transit.dot.gov/funding/grant-programs/capital-investments/about-program

Discretionary Bus and Bus Facilities (Section 5309): State of Good Repair Initiative

Grantor: Department of Transportation

Purpose: Provide funding to rehabilitate bus and bus facilities.

Eligibility: intermodal facilities must have adjacent connectivity with bus service.

Limitations: will prioritize the replacement and rehabilitation of intermodal facilities that support the connection of bus service with multiple modes of transportation, including but not limited to: rail, ferry, intercity bus, and private transportation providers.

More Information: https://www.transit.dot.gov/funding/grants/state-good-repair-grants-5337

Enhanced Mobility of Seniors & Individuals with Disabilities

Grantor: Department of Transportation

Purpose: Provides formula funding to states to assist private non-profit groups in meeting the transportation needs of older adults and people with disabilities when the transportation service provided is unavailable, insufficient, or inappropriate to meeting these needs. The program aims to improve mobility for seniors and individuals with disabilities by removing barriers to transportation services and expand the transportation mobility options. This program supports transportation services planned, designed, and carried out to meet the special transportation needs of seniors and individuals with disabilities in all areas – large urbanized (over 200,000), small urbanized (50,000-200,000), and rural (under 50,000).

Eligibility: States and designated recipients are direct recipients; eligible subrecipients include private non-profit organizations, states or local government authorities, or operators of public transportation.

Funding limitations: Funds are available to the states during the fiscal year of apportionment plus two additional years (total of three years).

More information: https://www.transit.dot.gov/funding/grants/enhanced-mobility-seniors-individuals-disabilities-section-5310

Grants for Buses and Bus Facilities Formula Program

Grantor: Department of Transportation

Purpose: Provides funding to states and transit agencies through a statutory formula to replace, rehabilitate, and purchase buses and related equipment and to construct bus-related facilities.

Eligibility: Designated recipients that operate fixed-route bus service or that allocate funding to fixed-route bus operators; and State or local governmental entities that operate fixed-route bus service.

Funding limitations: Funds are available the year appropriated plus three years.

More information: https://www.transit.dot.gov/funding/grants/busprogram

Grants for Rural Areas to Support Public Transportation- 5311

Grantor: Department of Transportation

Purpose: The Formula Grants for Rural Areas program provides capital, planning, and operating assistance to states to support public transportation in rural areas with populations of less than 50,000, where many residents often rely on public transit to reach their destinations. The program also provides funding for state and national training and technical assistance through the Rural Transportation Assistance Program.

Eligibility: Designated recipients that include planning, capital, operating, job access and reverse commute projects, and the acquisition of public transportation services.

Funding limitations: Funds are available the year appropriated plus two additional years. Funds are appropriated based on a formula that includes land area, population, revenue vehicle miles, and low-income individuals in rural areas. Must spend no less than 15 percent of its annual apportionment for development and support of intercity bus transportation.

More information: https://www.transit.dot.gov/rural-formula-grants-5311

National Trails Training Partnership

Grantor: American Trails and NTTP

Purpose: for planning, building, designing, funding, managing, enhancing, and supporting trails, greenways, and blue ways.

More information: http://www.americantrails.org/resources/funding/

Safe Routes To School

Grantor: Department of Transportation

Purpose: The Program's objectives are 1) to enable and encourage children in grades K-8, including those with disabilities, to walk and bicycle to school; 2) to make bicycling and walking to school a safer and more appealing transportation alternative, thereby encouraging a healthy and active lifestyle from an early age; and 3) to facilitate the planning, development, and implementation of projects and activities that will improve safety and reduce traffic, fuel consumption, and air pollution in the vicinity of schools.

Eligibility: Eligible applicants for infrastructure projects include state agencies and political subdivisions (a city or county within the State of Texas). Applications should present a unified solution for improving the safety of pedestrian or bicycle routes to schools within a community and may involve more than one partner.

Funding limitations: Safe Routes to School is a 100 percent federally funded cost-reimbursement program managed through the Texas Department of Transportation (TxDOT), Traffic Operations Division (TRF). Projects are funded through a statewide competitive process with funds limited to those authorized in the SRTS program. Cost-reimbursement means that sponsors will front the cost of the project and will be reimbursed through various stages of the project. In some cases, there will be no up-front funds required from the applicant.

More information: http://ftp.dot.state.tx.us/pub/txdot-info/ptn/programs/tasa-2017/2019-program-guide.pdf

Surface Transportation Block Grant Program (STBG)

Grantor: Department of Transportation

Purpose: The Surface Transportation Block Grant program (STBG) provides flexible funding that may be used by States and localities for projects to preserve and improve the conditions and performance on any Federal-aid highway, bridge and tunnel projects on any public road, pedestrian and bicycle infrastructure, and transit capital projects, including intercity bus terminals.

Eligibility: State, local, and tribal governments, including U.S. territories, transit agencies, port authorities, metropolitan planning organizations (MPOs), and other political subdivisions of State or local governments.

Funding limitations: N/A

More information: https://www.fhwa.dot.gov/specialfunding/stp/

The Bicycle Friendly Community (BFC) Program

Grantor: League of American Bicyclists.

Purpose: The program provides a roadmap to communities to improve conditions for bicycling and offers national recognition for communities that actively support bicycling.

Eligibility: Communities.

Information on applying to become a recognized Bicycle Friendly Community

More information: http://bikeleague.org/bfa

The Highway Safety Improvement Program (HSIP)

Grantor: U.S. Department of Transportation Federal Highway Administration.

Purpose: The goal is to achieve a significant reduction in traffic fatalities and serious injuries on all public roads.

Limitations: The HSIP requires states to develop and implement a Strategic Highway Safety Plan (SHSP). \$2.407 bn

More Information: https://www.fhwa.dot.gov/map21/funding.cfm

Transportation for Elderly Persons and Persons with Disabilities

Grantor: Department of Transportation

Purpose: provides formula funding to States for the purpose of assisting private non-profit groups in meeting the transportation needs of the elderly and persons with disabilities when the service provided is unavailable, insufficient/ inappropriate to meeting these needs.

Eligibility: States are direct recipients. Eligible sub recipients are private non-profit organizations, governmental authorities where no non-profit organizations are available to provide service and governmental authorities approve to coordinate services

Limitations: State allocated

More information: http://www.reconnectingamerica.org/resource-center/federal-grant-opportunities

Walk Friendly Community (WFC)

Grantor: U.S. Department of Transportation Federal Highway Administration.

Purpose: helps to promote safe walking environments in cities.

Eligibility: Individual cities and towns. Applications due June 15 and December 15.

Limitations: By applying will receive specific suggestions and resources on how to make needed changes for pedestrian safety.

More information: http://walkfriendly.org/

COMMUNITY FACILITIES

Community Facilities Direct Loan & Grant Program

Grantor: U.S. Department of Agriculture

Purpose: assist in the development of essential community facilities in rural areas and towns.

Eligibility: public entities such as municipalities, counties, and special-purpose districts, as well as non-profit corporations and tribal governments. Towns of up to 20,000 in population.

Limitations: Development Financing, Construction

Deadline: Open

More information: https://www.rd.usda.gov/programs-services/community-facilities-direct-loan-grant-program

Community Development Fund (Rural)

Grantor: Texas Department of Agriculture

Purpose: Grants to rural Texas cities and counties for basic infrastructure projects such as water/wastewater facilities, street improvements and drainage.

Eligibility: non-entitlement cities and counties whose populations are less than 50,000 and 200,000 respectively, and are not participating or designated as eligible to participate in the entitlement portion of the federal Community Development Block Grant Program.

Limitations: \$275,000-800,000, biennial basis and competition against 24 planning regions in the State.

Deadline: rolling

More information: http://www.texasagriculture.gov/GrantsServices/RuralEconomicDevelopment/RuralCommunityDevelopmentBlockGrant(CDBG)/CommunityDevelopment.aspx

Community Disaster Loan (CDL) Program

Grantor: FEMA

Purpose: Provides operational funding to help local governments that have incurred a significant loss in revenue, due to major disaster.

Eligibility: Local Governments

Funding limitations: max loan of \$5,000,000

Deadline: Rolling

More information: https://www.fema.gov/media-library/assets/documents/176527

Community Facilities Direct Loan & Grant Program

Grantor: U.S. Department of Agriculture

Purpose: assist in the development of essential community facilities in rural areas and towns.

Eligibility: public entities such as municipalities, counties, and special-purpose districts, as well as non-profit corporations and tribal governments. Towns of up to 20,000 in population.

Limitations: Development Financing, Construction

Deadline: Open

More information: https://www.rd.usda.gov/programs-services/community-facilities-direct-loan-grant-program

Disaster Relief Fund (Rural)

Grantor: Texas Department of Agriculture

Purpose: Cities and counties may apply following a disaster declaration or for qualifying urgent infrastructure needs.

Eligibility: Non-entitlement cities under 50,000 in population and non-entitlement counties that have a non-metropolitan population under 200,000 and are not eligible for direct CDBG funding from HUD may apply for funding through any of the Texas CDBG programs.

Limitations: \$50,000-350,000, official disaster status declaration

Deadline: Rolling

 $More\ information: http://www.texas agriculture.gov/GrantsServices/RuralEconomicDevelopment/RuralCommunityDevelopmentBlockGrant(CDBG)/Properties and the communityDevelopmentBlockGrant(CDBG)/Properties and the communityDevelopmentBlockGrant(CDBG)/Proper$

Disaster Relief. aspx

Event Trust Funds Program

Grantor: Texas Economic Development Division

Purpose: Event-specific trust funds created to help pay for qualified expenses associated with an event, to which both the State and applicant must contribute.

Eligibility: A municipality, county, or non-profit local organizing committee endorsed by a Texas municipality or county which has been selected to host a qualified event, if the event location in that Texas municipality or county.

Limitations: Applicants must contribute \$1 in local tax gains for every \$6.25 the State contributes to the fund.

Deadline: Rolling

More information: https://gov.texas.gov/business/page/event-trust-funds-program

Farm to School Grant Program

Grantor: USDA

Purpose: to assist implementation of programs that improve access to local foods in eligible schools, particularly farm to school programs.

Eligibility: Eligible Schools; State and Local Agencies; Indian Tribal Organizations Agricultural Producers or Groups of Agricultural Producers; and Non-Profit

Entities

Limitations: provides at least 25% of funding costs

More information: http://www.fns.usda.gov/farmtoschool/farm-school-grant-program

Farmers Market Promotion Program

Grantor: U.S. Department of Agriculture

Purpose: to increase domestic consumption of, and access to, locally and regionally produced agricultural products, and to develop new market opportunities for farm and ranch operations serving local markets by developing, improving, expanding, and providing outreach, training, and technical assistance to, or assisting in the development, improvement, and expansion of,

domestic farmers markets, roadside stands, community-supported agriculture programs, agritourism activities, and other direct producer-to-consumer market opportunities.

• Eligibility: Agricultural businesses, Agricultural cooperatives, Community Supported Agriculture (CSA) networks, CSA associations, Economic development corporations, Local governments, Non-profit corporations, Producer networks, Producer associations, Public benefit corporations, Regional farmers' market authorities and Tribal governments

• More information: https://www.ams.usda.gov/services/grants/fmpp

Grants to USA Libraries, Agencies, Schools, and Nonprofits for Rural Library Improvements

Grantor: Texas Grant

Purpose: Grants ranging from \$10,000 to \$50,000 to USA and territories libraries, agencies, schools, and non-profits for improvements to rural and small libraries.

Eligibility: Required registrations may take several weeks to complete

Limitations: Funding is intended for enhancements

More information: https://texas.grantwatch.com/grant/184904/grants-to-usa-libraries-agencies-schools-and-nonprofits-for-rural-library-improvements. html

Humanities Texas Grants

Grantor: Humanities Texas

Purpose: Enable communities throughout the State to develop programs of local interest promoting heritage, culture, and education. To support a wide range of public programs: lectures, panel discussions, and conferences; teacher institutes; reading- and film-discussion groups; interpretive exhibits; television and radio programming; film production; and interactive multimedia programming.

Eligibility: Non-profit organizations and state and local governmental entities

More information: https://www.humanitiestexas.org/grants

Public Assistance Grant Program

Grantor: FEMA

Purpose: to support communities' recovery from major disasters by providing them with grant assistance for debris removal, life-saving emergency protective measures, and restoring public infrastructure.

Eligibility: Local Governments, states, tribes, territories and certain private non-profit organization

Limitations: The federal share of assistance is not less than 75 percent of the eligible cost. The Recipient determines how the non-federal share (up to 25 percent) is split with the sub-recipients (i.e. eligible applicants).

Deadline: Rolling

More information: https://www.fema.gov/public-assistance-local-state-tribal-and-non-profit

Robert Wood Johnson Foundation Pioneering Ideas Brief Proposals

Grantor: Robert Wood Johnson Foundation

Purpose: The Texas Reads Grant funds public library programs to promote reading and literacy within local communities.

Eligibility: Eligible public libraries, must be members of the Texas Library system

Limitations: Maximum grant award is \$10,000. Grant will fund costs such as materials, professional services, and other operating expenses.

Deadline: Opens February 14, 2020

More information: https://www.rwjf.org/en/how-we-work/submit-a-pioneering-ideas-brief-proposal.html

Rural Health Network Development Planning Program

Grantor: Health Resource & Services Administration

Purpose: The purpose of the Network Planning program is to assist in the development of an integrated health care network, specifically with network participants who do not have a history of formal collaborative efforts. Network Planning goals are: (i) to achieve efficiencies; (ii) to expand access to, coordinate, and improve the quality of essential health care services; and (iii) to strengthen the rural health care system as a whole.

Eligibility: Eligible applicants must be rural non-profit private or rural public entities that represent a consortium/network composed of three or more health care providers.

Limitations: N/A

More information: https://www.hrsa.gov/grants/fundingopportunities/default. aspx?id=d69c77dc-272b-4bdc-af32-85fa2de10542

Rural LISC - Community Facilities Fund

Grantor: National Center for Mobility Management

Purpose: to provide capital to help develop and improve essential community facilities in rural areas. Rural LISC utilizes this fund to provide permanent and construction-to-permanent financing for rural community facilities, including health care centers, hospitals, educational facilities, and other nonprofit and public facilities in rural communities with populations under 20,000.

Eligibility: Non-profits or public entities

Limitations: \$100,000 - \$8,000,000.

Deadline: Assigned every two years. 2021

More information: https://nationalcenterformobilitymanagement.org/challenge-2019/School

Texas Capital Fund (Rural)- Infrastructure/ Real Estate Development Programs

Grantor: Texas Department of Agriculture

Purpose: Supports rural business development, retention and expansion by providing funds for public infrastructure, real estate development, or the elimination of deteriorated conditions. Provides grants or zero-interest loans for infrastructure and building improvements to create or retain permanent jobs.

• Application Deadline: February, May, August & November 2020

• Funding Limitation: \$1,000,000

• More information: http://texasagriculture.gov/GrantsServices/RuralEconomicDevelopment/TexasCapitalFund.aspx

Texas Reads Grants

Grantor: Texas State and Library Archives Commission

Purpose: The Texas Reads Grant funds public library programs to promote reading and literacy within local communities.

Eligibility: Eligible public libraries, must be members of the Texas Library system

Limitations: Maximum grant award is \$10,000. Grant will fund costs such as materials, professional services, and other operating expenses.

Texas Treasures Grants

Grantor: Texas State and Library Archives Commission

Purpose: Designed to help libraries make their special collections more accessible for the people of Texas and beyond.

Eligibility: Eligible public libraries, must be members of the TexShare Library Consortium.

Limitations: Maximum grant award is \$7,500. Grant will fund costs to increase accessibility such as organizing, cataloging, indexing, or digitizing local materials.

Deadline: March 8, 2020

Urgent Need Fund (Rural)

Grantor: Texas Department of Agriculture

Purpose: Grants that will restore rural infrastructure whose sudden failure poses an imminent threat to life or health.

Eligibility: Non-entitlement cities under 50,000 in population and non-entitlement counties that have a non-metropolitan population under 200,000 and are not eligible for direct CDBG funding from HUD may apply for funding through any of the Texas CDBG programs.

Limitations: \$25,000-250,000, requires assessment.

Deadline: Applications are accepted by invitation.

 $More\ information: http://www.texas agriculture.gov/Grants Services/Rural Economic Development/Rural Community Development Block Grant (CDBG)/More information: http://www.texas agriculture.gov/Grants Services/Rural Economic Development/Rural Community Development Block Grant (CDBG)/More information: http://www.texas agriculture.gov/Grants Services/Rural Economic Development/Rural Community Development Block Grant (CDBG)/More information: http://www.texas agriculture.gov/Grants Services/Rural Economic Development Block Grant (CDBG)/More information: http://www.texas agriculture.gov/Grants Services/Rural Economic Development Block Grant (CDBG)/More information: http://www.texas agriculture.gov/Grants Services/Rural Economic Development Block Grant (CDBG)/More information: http://www.texas agriculture.gov/Grants Services/Rural Economic Development Block Grant (CDBG)/More information: https://www.texas agriculture.gov/Grants Services/Rural Economic Development Block Grant (CDBG)/More information: https://www.texas agriculture.gov/Grants Grant (CDBG)/More information: https://www.texas agriculture.gov/Grants Grant (CDBG)/More information: https://www.texas agriculture.gov/Grants Grant (CDBG)/More information: https://www.texas agriculture.gov/Grant (CDBG)/More information: https://www.texas agriculture.gov/Grant$

UrgentNeedFund.aspx

ECONOMY

Community Advantage Program

Grantor: U.S. Small Business Administration

Purpose: Loans are primarily designed for newer, veteran-owned, and underserved businesses that have difficulty securing traditional financing and can benefit from management and technical assistance.

Eligibility: small businesses

Max loan amount: \$ 250,000

Interest rate: prime + 6%

Terms: up to 25 years of real estate, 10 years for equipment and working capital

Guarantee: 75 to 90%

More information: https://fitsmallbusiness.com/sba-community-advantage-loan-program/

High Demand Job Training Program

Grantor: Texas Workforce Commission (TWC)

Purpose: to provide high-demand occupational job training in local workforce areas; to support Boards in partnering with local EDCs that use their local economic development sales taxes for high-demand job training.

Eligibility: Local Workforce Development Board

Limitations: one million dollars. Funds will be available through August 30, 2020.

More information: https://twc.texas.gov/high-demand-job-training-program

Jobs & Education for Texans (JET) Grant Program

Grantor: Texas Workforce Commission (TWC)

Purpose: provides grants to eligible educational institutions to defray the start-up costs associated with developing career and technical education programs; Supports new, emerging industries or high-demand occupations; Offers new or expanded dual credit career and technical educational opportunities in public high schools.

Eligibility: Public community, State or technical colleges; Independent school districts (ISD) entered into a partnership with a public community, State or technical college

Limitations: \$10 million each biennium. Rolling Applications.

More information: https://twc.texas.gov/partners/jobs-education-texans-jet-grant-program

Rural Business Development Grants

Grantor: USDA

Purpose: The RBEG program provides grants for rural projects that finance and facilitate the development of small and emerging rural businesses help fund distance learning networks, and help fund employment related adult education programs.

Eligibility: Rural public entities (towns, communities, State agencies, and authorities), Indian tribes and rural private non-profit corporations are eligible to apply for funding.

Limitations: Generally grants range \$10,000 up to \$500,000.

Deadline: April (annually)

 $More\ Information: http://www.rd.usda.gov/programs-services/rural-business-development-grants$

SBA 7(a) Loan

Grantor: U.S. Small Business Administration

Purpose: to help small businesses to purchase real estate, equipment, working capital, or inventory.

Eligibility: small businesses

Max loan amount: \$ 5 million

Interest rate: generally prime + a reasonable rate capped at 2.75%

Terms: loan term varies according to the purpose of the loan, generally up to 25 years of real estate, 10 years for other fixed assets and working capital

Guarantee: 50 to 90%

More information: https://www.sba.gov/partners/lenders/7a-loan-program

SBA Disaster Loan Assistance (Business Physical Disaster Loans)

Grantor: U.S. Small Business Administration

Purpose: If you are in a declared disaster area and have experienced damage to your business, you may be eligible for financial assistance from the SBA. Businesses of any size and most private non-profit organizations may apply to the SBA for a loan to recover after a disaster. These loan proceeds may be used for the repair or replacement of Real property, Machinery, Equipment, Fixtures, Inventory and Leasehold improvements.

Eligibility: A business of any size or most private non-profit organizations that are located in a declared disaster area and has incurred damage during the disaster may apply for a loan to help replace damaged property or restore its pre-disaster condition.

Loan amount: up to \$2 million to qualified businesses or most private nonprofit organizations.

More information: https://disasterloan.sba.gov/ela/Information/BusinessPhysicalLoans

SBA Export Express Loan

Grantor: U.S. Small Business Administration

Purpose: for business purposes that will enhance a company's export development. Export Express can take the form of a term loan or a revolving line of credit. As an example, proceeds can be used to fund participation in a foreign trade show, finance standby letters of credit, translate product literature for use in foreign markets, finance specific export orders, as well as to finance expansions, equipment purchases, and inventory or real estate acquisitions, etc.

Eligibility: Any business that has been in operation, although not necessarily in exporting, for at least 12 full months and can demonstrate that the loan proceeds will support its export activity.

Loan amount: up to \$500,000

More information: https://www.sba.gov/offices/headquarters/oit/resources/5715

SBA Express Loan

Grantor: U.S. Small Business Administration

Purpose: to buy real estate, refinance debt, and access working capital.

Eligibility: small businesses

Max loan amount: \$350,000

Interest rate: for loans less than \$50,000, prime + 6.5%; for loans of \$50,000 and greater, prime+4.75%.

Terms: loan term varies according to the purpose of the loan, generally up to 25 years of real estate, 10 years for other fixed assets and working capital

Guarantee: 50%

More information: https://www.fundera.com/business-loans/guides/sba-express-loan

SBA International Trade Loan

Grantor: U.S. Small Business Administration

Purpose: provides small businesses with enhanced export financing options for their export transactions, to help small businesses enter and expand into international markets and, when adversely affected by import competition, make the investments necessary to better compete. The ITL offers a combination of fixed asset, working capital financing and debt refinancing with the SBA's maximum guaranty— 90 percent— on the total loan amount.

Eligibility: small businesses

Loan amount: \$5 million

More information: https://www.sba.gov/offices/headquarters/oit/resources/14832

SBA Microloan Program

Grantor: U.S. Small Business Administration

Purpose: Loans are primarily designed for newer, veteran-owned, and underserved businesses that have difficulty securing traditional financing and can benefit from management and technical assistance.

Eligibility: small businesses

Max loan amount: \$ 500 to \$ 50,000

Interest rate: loans less than \$10,000, lender cost + 8.5%; loans \$10,000 and greater, lender cost + 7.75%;

Terms: lender negotiated, no early payoff penalty

More information: https://www.sba.gov/loans-grants/see-what-sba-offers/ sba-loan-programs/microloan-program% 20

SBA Working Capital Program

Grantor: U.S. Small Business Administration

Purpose: to purchase inventory to make the products you export or to finance receivables.

Eligibility: small businesses

Loan amount: \$5 million

Interest Rate: negotiated between lender and business, fixed or variable rate.

Terms: typically one year, cannot exceed three years

Guarantee: up to 90%

More information: https://www.sba.gov/business-guide/grow-your-business/ export-products

Skills for Small Business

Grantor: Texas Workforce Commission (TWC)

Purpose: supports businesses with fewer than 100 employees, emphasizes training for new workers, and helps upgrade the skills of incumbent workers.

Eligibility: small businesses

Limitations: funds tuition and fees up to \$1,800 per newly hired employee and up to \$900 per incumbent employee. An individual employee can participate once per 12-month period. Funding for training is for full-time employees.

More information: https://twc.texas.gov/programs/skills-small-business-program-overview

Small Business Administration Loan programs

Grantor: U.S. Small Business Administration

Purpose: works with lenders to provide loans to small businesses. The agency doesn't lend money directly to small business owners. Instead, it sets guidelines for loans made by its partnering lenders, community development organizations, and micro-lending institutions. General Small Business Loans, Microloan Program, Real Estate & Equipment Loans, and Disaster Loans.

Eligibility: small businesses

More information: http://www.sba.gov/loanprograms

The Texas Workforce Commission's Skill Development Program

Grantor: Texas Workforce Commission through Texas Legislature

Purpose: provides grants to community and technical colleges to provide customized job training programs for businesses who want to train new workers or upgrade the skills of their existing workforce.

Eligibility: A business, a consortium of businesses, or trade union identifies a training need, and then partners with a public community or technical college.

Limitations: Texas Administrative Code, Title 40, Part 20, Chapter 803 and Texas Labor Code, Chapter 303.

More Information: http://www.twc.state.tx.us/partners/skills-development-fund

The Trade Adjustment Assistance Community College and Career Training (TAACCCT) Grant Program

Grantor: U.S. Department of Labor and Department of Education

Purpose: provides community colleges and other eligible institutions of higher education with funds to expand and improve their ability to deliver education and career training programs

Eligibility: are suited for workers who are eligible for training under the TAA for Workers program, and prepare program participants for employment in high-wage, high-skill occupations.

Limitations: have to be completed in two years or less

More information: http://www.doleta.gov/taaccct/

DOWNTOWN AND HISTORIC PRESERVATION

Business Improvement Districts

Grantor: Housing and Economic Development

Purpose: for a range of services and/or programs, including marketing and public relations, improving the downtown marketplace or city/town center, capital improvements, public safety enhancements, and special events

More information: http://www.mass.gov/hed/community/planning/bid.html

Certified Local Government Grants (CLG)

Grantor: U.S. Department of the Interior

Purpose: Support and strengthen local preservation activities by encouraging communities to develop an action plan. CLG are mainly grants for the development of historic preservation programs, but they can also be used for the preparation of architectural drawings, façade studies, and condition assessments.

Eligibility: Local, State, and Federal governments

Limitations: States receive annual appropriations from the Federal Historic Preservation Fund.

More information: https://www.nps.gov/clg/

Community Development Block Grants (CDBG)

Grantor: U.S. Department of Housing and Urban Development

Purpose: Formula grants for local governments to carry out community and economic development activities.

Eligibility: State allocated Limitations: Apportioned to the States by a formula

More Information: http://www.reconnectingamerica.org/resource-center/federal-grant-opportunities/

Community Facilities Direct Loan & Grant Program

Grantor: U.S. Department of Agriculture

Purpose: assist in the development of essential community facilities in rural areas and towns.

Eligibility: public entities such as municipalities, counties, and special-purpose districts, as well as non-profit corporations and tribal governments. Towns of up to 20,000 in population.

Limitations: Development Financing, Construction

Deadline: Open

More information: https://www.rd.usda.gov/programs-services/community-facilities-direct-loan-grant-program

Community Restoration and Resiliency Fund

Grantor: Keep America Beautiful (KAB)

Purpose: provides immediate and long-term support for initial and ongoing cleanup efforts and helps rebuild vital public spaces: parks, greenways, community gateways, Main Street/downtown areas, open spaces and more.

Eligibility: KAB certified affiliates.

More Information: https://www.kab.org/resources/community-restoration-and-resiliency-fund

Federal Historic Preservation Tax Incentives

Grantor: National Park Services

Purpose: encourage private sector investment in the rehabilitation and re-use of historic buildings. The community revitalization program is one of the nation's most successful and cost-effective community revitalization programs.

Limitations: a 20% tax credit for the certified rehabilitation of certified historic structures; a 10% tax credit for the rehabilitation of non-historic, non-residential buildings built before 1936.

More information: http://www.nps.gov/tps/tax-incentives.htm

Hart Family Fund for Small Towns

Grantor: National Fund for Historic Preservation

Purpose: intended to encourage preservation at the local level by providing seed money for preservation projects in small towns.

Eligibility: Competition.

Limitations: range from \$2,500 to \$10,000.

More Information: https://forum.savingplaces.org/build/funding/grant-seekers/specialprograms/hart-family-fund

National Environmental Policy Act and/or the National Historic Preservation Act Review

Grantor: National Endowment for the Arts

Purpose: The grant will fund, The commissioning and installation of temporary or permanent outdoor furnishings such as benches or market structures or art such as a sculpture or mural, an arts festival in a park, design planning and services for projects that may involve a historic site, structure, or district.

Eligibility: A project involving or occurring near a district, site, building, landscape, structure or object that is 50 years old and therefore eligible for inclusion in the National Register of Historic Places (please note that in some instances, buildings or structures may be included in or eligible for inclusion in the National Register of Historic Places that are less than 50 years old).

More Information: hthttps://www.arts.gov/grants-organizations/art-works/ arts-education

Preservation Technology and Training Grants

Grantor: U.S. Department of the Interior

Purpose: provides funding for innovative research that develops new technologies or adapt existing technologies to preserve cultural resources. Grant recipients undertake innovative research and produce technical reports which respond to national needs in the field of historic preservation.

Eligibility: federal agencies, states, tribes, local governments, and non-profit organizations.

Funding Limitation: Up to \$30,000

Deadline: February 14, 2020

More information: https://www.ncptt.nps.gov/grants/preservation-technology-and-training-grants/

Texas Capital Fund (Rural)- Main Street/ Downtown Revitalization Programs

Grantor: Texas Department of Agriculture

Purpose: Supports rural business development, retention and expansion by providing funds for public infrastructure, real estate development, or the elimination of deteriorated conditions. Provides grant funds for public infrastructure to eliminate deteriorated conditions and foster economic development in historic main street areas and rural downtown areas.

Application Deadline: October 2019

Funding Limitation: \$350,000

More information: http://texasagriculture.gov/GrantsServices/RuralEconomicDevelopment/TexasCapitalFund.aspx

The Cynthia Woods Mitchell Fund for Historic Interiors

Grantor: National Fund for Historic Preservation

Purpose: to assist in the preservation, restoration, and interpretation of historic interiors.

Eligibility: Only Organizational Level Forum members or Main Street America members of the National Trust are eligible to apply for funding from the Cynthia Woods Mitchell Fund for Historic Interiors. Competition.

Limitations: range from \$2,500 to \$10,000

More Information: https://forum.savingplaces.org/build/funding/grant-seekers/specialprograms/cynthia-woods-mitchell-fund

The Federal Historic Preservation Tax Incentives program

Grantor: The National Park Service and the Internal Revenue Service in partnership with State Historic Preservation Offices.

Purpose: Encourage private sector investment in the rehabilitation and re-use of historic buildings. The community revitalization program is one of the nation's most successful and cost-effective community revitalization programs.

Limitations: a 20% tax credit for the certified rehabilitation of certified historic structures; a 10% tax credit for the rehabilitation of non-historic, non-residential buildings built before 1936.

• More information: https://www.nps.gov/TPS/tax-incentives.htm

The Peter H. Brink Leadership Fund

Grantor: National Fund for Historic Preservation

Purpose: to support the leadership and effectiveness of staff and board members of preservation organizations to fulfill their mission and to create a stronger, more effective preservation movement.

Limitation: reimburse travel costs and provide an honorarium for the mentor up to a maximum total of \$2,500. Applications are accepted on a rolling basis throughout the year.

More Information: https://forum.savingplaces.org/build/funding/grant-seekers/specialprograms/brink-fund

The Southwest Intervention Fund

Grantor: National Fund for Historic Preservation

Purpose: provides support for preservation planning efforts and enables prompt responses to emergency threats or opportunities in the eligible states.

Eligibility: Southwest region, exclusively in Arizona, Colorado, New Mexico, West Texas* and Utah.

Limitations: Grants generally range from \$2,500 to \$10,000.

Deadlines: February 1, June 1, October 1 annually.

More Information: https://forum.savingplaces.org/build/funding/grant-seekers/specialprograms/southwest-fund

PARKS

Acres for America

Grantor: Wells Fargo and National Fish and Wildlife Foundation Chloe Elberty (Coordinator) Chloe. Elberty @nfwf.org 202-595-2434

Purpose: Grant - "The Resilient Communities program will award approximately \$ 3 million in grants to projects in 2019. Each grant will range from \$200,000 to \$500,000 depending on category and will be awarded to eligible entities working to help communities become more resilient. This program has one round of applications per year and awards approximately 4 to 8 grants annually."

Eligibility: Eligible applicants include non-profit 501(c) organizations, local governments, Native American tribes.

Limitations: \$200,000 to \$500,000 The ratio of matching funds offered is one criterion considered during the review process and projects that meet or exceed a 1:1 match ratio will be more competitive.

Deadline: Assigned annually

More information: Description of Acres for America- https://www.nfwf.org/acresforamerica/Pages/home.aspx; Request for proposal information- https://www.nfwf.org/acresforamerica/Pages/2019rfp.aspx

Agricultural Water Conservation Grant and Loan Programs

Grantor: Texas Water Development Board (TWDB)

Purpose: Provides financial assistance for agricultural water conservation projects in Texas.

Eligibility: State agencies, Political Subdivisions.

Funding limitations: up to \$600,000 annually; Low-interest loans with fixed interest rates, up to 10-year repayment terms.

Deadline: Rolling

More information: http://www.twdb.texas.gov/financial/programs/AWCL/ index.asp

Building Blocks for Sustainable Communities

Grantor: Environmental Protection Agency

Purpose: Building Blocks for Sustainable Communities provides quick, targeted technical assistance to selected communities using a variety of tools that have demonstrated results and widespread application. The purpose of delivering these tools is to stimulate a discussion about growth and development and strengthen local capacity to implement sustainable approaches.

Eligibility: states, territories, Indian Tribes, interstate organizations, intrastate organizations, and possessions of the U.S., including the District of Columbia; public and private universities and colleges, hospitals, laboratories, and other public or private non-profit institutions.

Limitations: Selected communities receive assistance in the form of a facilitated process that includes a one- or two-day in the community with a team of national experts in disciplines that match the community's needs. Application required.

Deadline: Application: Rolling

More Information: http://www2.epa.gov/smartgrowth/building-blocks-sustainable-communities

Clean Water State Revolving Fund (CWSRF)

Grantor: Texas Water Development Board (TWDB)

Purpose: This program provides low-interest loans that can be used for planning, design, and construction of wastewater treatment facilities, wastewater recycling and reuse facilities, collection systems, storm water pollution control, nonpoint source pollution control, and estuary management projects.

Eligibility: The program is open to a range of borrowers including municipalities, communities of all sizes, farmers, homeowners, small businesses, and nonprofit organizations. Project eligibility varies according to each State's program and priorities. Loans for wastewater treatment plant projects are only given to political subdivisions with the authority to own and operate a wastewater system.

Funding limitations: The program offers fixed and variable rate loans at subsidized interest rates. The maximum repayment period for a CWSRF loan is 30 years from the completion of project construction. Mainstream funds offer a net long-term fixed interest rate of 1.30% below market rate for equivalency loans (project adheres to federal requirements) and 0.95% for non-equivalency (project adheres to state requirements) loans. Disadvantaged community funds may be offered to eligible communities with principal forgiveness of 30%, 50%, or 70% based upon the adjusted annual median household income and the household cost factor.

Deadline: Rolling application

More information: http://www.twdb.texas.gov/financial/programs/CWSRF/

Community Development Block Grant Mitigation Funds

Grantor: Texas General Land Office

Purpose: These funds were allocated to Texas by the U.S. Department of Housing and Urban Development (HUD) for mitigation programs, projects, and planning in the areas affected by Hurricane Harvey as well as 2015 and 2016 Floods

Eligibility: Areas affected by Hurricane Harvey or other floods

Deadline: Rolling

More information: https://recovery.texas.gov/public-notices/index.html Community Outdoor Outreach Program (CO-OP) Grants

Grantor: Texas Parks and Wildlife Department

Purpose: The CO-OP grant helps to introduce under-served populations to the services, programs, and sites of Texas Parks & Wildlife Department.

Eligibility: Grants are awarded to non-profit organizations, schools, municipalities, counties, cities, and other tax-exempt groups.

Limitations: This is not a land acquisition or construction grant; this is only for programs.

Deadline: December 4, 2020

More information: https://tpwd.texas.gov/business/grants/recreation-grants/ community-outdoor-outreach-program-co-op-grants

Community & Recovery Tree Planting Grants

Grantor: Keep America Beautiful (KAB)

Purpose: reducing levels of carbon dioxide (CO2) and greenhouse gas emissions through strategic plantings; emphasizing the importance of native trees; or planting fruit trees to produce fruit for local consumption, planting trees that have a greater likelihood of withstanding disasters (e.g., roots hold soil and prevent erosion, lessen runoff to mitigate flooding).

Eligibility: KAB certified affiliates.

Limitations: \$5,000

Deadline: October 22, 2020

More information: https://www.kab.org/resources/community-grants

Drinking Water State Revolving Fund (DWSRF)

Grantor: Texas Water Development Board (TWDB)

Purpose: Provides low-cost financial assistance for planning, acquisition, design, and construction of water infrastructure.

Eligibility: Publicly and privately owned community water systems, including non-profit water supply corporations and non-profit, non-community public water systems. Both below market interest rate loans and loan forgiveness (similar to grants) is offered.

Limitations: Loan - additional subsidies available for disadvantaged communities, green projects, very small systems, and urgent need situations. 2.15% Loan origination fee.

Deadline: Rolling application

More information: http://www.twdb.texas.gov/financial/programs/DWSRF/ index.asp

Economically Distressed Areas Program

Grantor: Texas Water Development Board (TWDB)

Purpose: This program provides financial assistance for water and wastewater services in economically distressed areas where present facilities are inadequate to meet residents' minimal needs. The program also includes measures to prevent future substandard development.

Eligibility: Projects must be located in an area that was established as a residential subdivision as of June 1, 2005, median household income less than 75% of the median state household income, has an inadequate water supply or sewer services to meet minimal residential needs and a lack of financial resources to provide water supply or sewer services to satisfy those needs. All political subdivisions, including cities, counties, water districts, and non-profit water supply corporations, are eligible to apply for funds. The applicant, or its designee, must be capable of maintaining and operating the completed system.

Funding limitations: Financial support is in the form of grant or combination of a grant and a loan. The program does not fund ongoing operation and maintenance expenses, nor does it fund new development.

Deadline: Rolling

More information: http://www.twdb.texas.gov/financial/programs/EDAP/

FEMA Flood Mitigation Assistance (FMA) Grants

Grantor: Texas Water Development Board (TWDB)

Purpose: The Flood Mitigation Assistance (FMA) program provides grants to assist communities in implementing measures to reduce or eliminate the long-term risk of flood damage to buildings, manufactured homes, and other structures insurable under the National Flood Insurance Program (NFIP).

Eligibility: Political subdivision (including any Indian or authorized tribal or native organization) that has zoning and building code jurisdiction over a particular area having special flood hazards and is participating in the NFIP.

Funding Limitations: FEMA may contribute up to 75 percent of the total eligible costs. At least 25 percent of the total eligible costs must be provided by a nonfederal source.

Deadline: January 31, 2020

• More information at http://www.fema.gov/flood-mitigation-assistance-grant-program

Hazard Mitigation Grant Program

Grantor: FEMA

Purpose: provides grants to states and local governments to implement long-term hazard mitigation measures after a Major Disaster Declaration.

Eligibility: state, territorial, and local governments, Federally-recognized tribes or tribal organizations, and certain non-profit organizations. Individual homeowners and businesses may not apply directly to the program; however, a community may apply on their behalf.

Deadline: The applicant must submit all HMGP sub applications to FEMA within 12 months of the date of the Presidential Major Disaster Declaration.

More information: https://www.fema.gov/hazard-mitigation-grant-program-guide-state/local-governments

Landowner Incentive Program (LIP)

Grantor: Texas Parks and Wildlife Department (TPWD)

Purpose: The program offers project cost-sharing for projects that positively impact the valuable riparian areas and watershed in Texas. Projects showing the greatest benefit to targeted watersheds will receive priority as do projects offering long-term protection, long-term monitoring and greater than the required minimum landowner contribution.

Eligibility: Eligible parties include private, non-federal landowners wishing to enact good conservation practices on their lands in targeted eco-regions. Targeted eco-regions may change from year to year.

Funding limitations: Contracts will require a minimum of 25% landowner contribution (in-kind labor, materials, monetary, etc.).

Deadline: Rolling application

More information: http://www.tpwd.state.tx.us/landwater/land/private/lip

Outdoor Recreation Grants

Grantor: Texas Parks and Wildlife Department

Purpose: This grant provides 50% matching grant funds to acquire and develop parkland or to renovate existing public recreation areas.

Eligibility: For municipalities, counties, MUDs and other local units of government with populations less than 500,000. Eligible sponsors include cities, counties, MUDs, river authorities, and other special districts.

Limitations: Projects must be completed within three years of approval. The master plans submission deadline is at least 60 days prior to the application deadline.

Deadline: December 4, 2020

More information: For complete information on this grant, please download the Outdoor Recreation Grant Application; http://www.nps.gov/lwcf/index.htm

Recreation Grants

Grantor: Texas Parks and Wildlife Department

Purpose: This grant was created to meet recreation needs. The grant provides 50% matching grant funds to eligible municipalities and counties. Funds must be used for development or acquisition of parkland.

Eligibility: Must be a small Texas community with a population of 20,000 and under. Eligible projects include ball fields, boating, fishing, and hunting facilities, picnic facilities, playgrounds, swimming pools, trails, camping facilities, beautification, restoration, gardens, sports courts and support facilities.

• Deadline: December 4, 2020

• More information: https://tpwd.texas.gov/business/grants/recreation-grants

Recreational Trail Grants

Grantor: Texas Parks and Wildlife Department

Purpose: TPWD administers the National Recreational Trails Fund in Texas under the approval of the Federal Highway Administration (FHWA). This federally funded program receives its funding from a portion of federal gas taxes paid on fuel used in non-highway recreational vehicles.

Eligibility: Funds can be spent on both motorized and non-motorized recreational trail projects such as the construction of new recreational trails, to improve existing trails, to develop trailheads or trailside facilities, and to acquire trail corridors.

Limitations: The grants can be up to 80% of project cost with a maximum of \$200,000 for non-motorized trail grants and currently there is not a maximum amount for motorized trail grants (call 512-389-8224 for motorized trail grant funding availability).

Deadline: February 1, 2020

More information: https://tpwd.texas.gov/business/grants/recreation-grants/ recreational-trails-grants;

Recreational Trails Program (RTP)

Grantor: Department of Transportation's Federal Highway Administration (FHWA)

Purpose: provides funds to the States to develop and maintain recreational trails and trail-related facilities for both non motorized and motorized recreational trail uses

More information: https://www.fhwa.dot.gov/environment/recreational_trails/

Resilient Communities Program

Grantor: Wells Fargo and National Fish and Wildlife Foundation Carrie Clingan (Director) carrie.clingan@nfwf.org

Purpose: Grant - "Grants will be offered once a year to support priority projects in states and communities associated with Wells Fargo operations. Additional priorities and funding guidelines may be found within the program's Request for Proposals."

Eligibility: Eligible applicants include non-profit 501(c) organizations, local governments, Indian tribes.

Funding Limitations: \$200,000 to \$500,000 (The ratio of matching funds offered is one criterion considered during the review process and projects that meet or exceed a 1:1 match ratio will be more competitive.)

Deadline: November 1, 2020

More information: Description of Resilient Communities Program- https://www.nfwf.org/resilientcommunities/Pages/home.aspx; Request for Proposal Information-https://www.nfwf.org/resilientcommunities/Pages/2019rfp.aspx

Rivers, Trails and Conservation Assistance (15.921)

Grantor: Department of the Interior

Purpose: will help create local, regional and State networks of parks, rivers, trails, greenways and open spaces by collaborating with community partners and National Park areas in every State.

Eligibility: Private non-profit organizations and Federal, State and local government agencies. Private non-profit organizations and Federal, State and local government agencies. Not applicable. OMB Circular No. A-87 applies to this program

Limitations: Range \$3,000 to \$237,000; Average \$45,000.

More Information: https://www.cfda.gov/index?s=program&mode=form&tab=core&id=0eb58e82a9a678d4d621062e2ea27978

Rural Water Assistance Fund (RWAF)

Grantor: Texas Water Development Board (TWDB)

Purpose: To assist small rural utilities to obtain low-cost financing for water and wastewater projects. The program also offers tax-exempt equivalent interest rate loans with long-term finance options.

Eligibility: "rural political subdivisions"- non-profit water supply corporations, districts, municipalities serving a population of 10,000 or less, and counties in which no urban area has a population exceeding 50,000.

Funding limitations: Only loans offered

Deadline: Rolling

More information: http://www.twdb.texas.gov/financial/programs/RWAF/ index.asp

Rural Water & Waste Disposal Loan & Grant Program

Grantor: U.S. Department of Agriculture (USDA)

Purpose: Provides funding for clean and reliable drinking water systems, sanitary sewage disposal, sanitary solid waste disposal, and storm water drainage to households and businesses in eligible rural areas.

Eligibility: Rural areas, cities, and towns with a population up to 10,000

Limitations: quarterly interest rates, maximum repayment period 40 years

Deadline: Rolling

More information: http://www.rd.usda.gov/programs-services/water-waste-disposal-loan-grant-program

Rural Water & Waste Disposal Loan Guarantees

Grantor: U.S. Department of Agriculture (USDA)

Purpose: To help private lenders provide affordable financing to qualified borrowers to improve access to clean, reliable water and waste disposal systems for households and businesses in rural areas.

Eligibility: Rural areas, cities, and towns with a population up to 10,000

Limitations: 90% private lender

Deadline: Rolling

More information: http://www.rd.usda.gov/programs-services/water-waste-disposal-loan-guarantees

Smart Growth Implementation Assistance (SGIA) program

Grantor: Environmental Protection Agency

Purpose: focuses on complex or cutting-edge issues, such as stormwater management, code revision, transit-oriented development, affordable housing, infill development, corridor planning, green building, and climate change.

Eligibility: Tribes, states, regions, local governments, as well as non-profits that have a partnership with a government entity.

Limitations: Applicants can submit proposals under 4 categories: community resilience to disasters, job creation, the role of manufactured homes in sustainable neighborhood design or medical and social service facilities siting.

Deadline: Rolling

More Information: http://www2.epa.gov/smartgrowth/smart-growth-implementation-assistance

State Participation Program- Regional Water and Wastewater Facilities

Grantor: Texas Water Development Board (TWDB)

Purpose: Provides funding and assume a temporary ownership interest in a regional water, wastewater, or flood control project when the local sponsors are unable to assume debt for an optimally sized facility. Allows for the "right sizing" of projects in consideration of future needs.

Eligibility: Political subdivision of the State, including a water supply corporation, that can sponsor construction of a regional water or wastewater project

Funding limitations: Loans offered. The State Participation program has no available funding until appropriations are received from the Legislature.

Deadline: Rolling

More information: http://www.twdb.texas.gov/financial/programs/SPP/index. asp

State Water Implementation Fund for Texas (SWIFT)

Grantor: Texas Water Development Board (TWDB)

Purpose: This program helps communities to develop cost-effective water supplies by providing low-interest loans, extended repayment terms, deferral of loan repayments, and incremental repurchase terms.

Eligibility: Any political subdivision or non-profit water supply corporation with a project included in the most recently adopted state water plan.

Funding limitations: Financial support is in the form of a variety of loans and is available twice a year. A priority rating process applies. Grants are not available.

Deadline: September 27, 2020

More information: http://www.twdb.texas.gov/financial/programs/SWIFT/ index.asp

Texas Water Development Fund (DFund)

Grantor: Texas Water Development Board (TWDB)

Purpose: This program enables the TWDB to fund projects with multiple purposes (e.g., water and wastewater) in one loan.

Eligibility: Political subdivisions (cities, counties, districts, and river authorities) and non-profit water supply corporations.

Funding limitations: Loans offered.

Deadline: Rolling application

More information: http://www.twdb.texas.gov/financial/programs/TWDF/index.asp

The Conservation Fund

Grantor: "A non-profit organization that operates with an entrepreneurial culture" Reggie Hall (Director) rhall@conservationfund.org 703-908-5825

Purpose: Conservation Loan - to conserve America's legacy of land and water resources

Eligibility: Non-profit, municipal and tribal organizations in good standing

Funding Limitations: Minimum Loan Amount: \$200,000 (extraordinary exceptions considered).

Interest: Contact for current rate.

Term: Minimum of 90 days and a maximum of 3 years (extraordinary exceptions considered). If a loan is needed for less than 90 days, 90 days' worth of interest will be due at maturity.

Payment Schedule: To be negotiated.

More information:

Description of the conservation fund program- https://www.conservationfund.org/images/resources/Conservation Loans Program.pdf

Application and specifics- https://www.conservationfund.org/images/programs/files/Loan Application 2017.pdf

The Lorrie Otto Seeds for Education Grant Program

Grantor: Donations

Purpose: For more than 20 years, this Wild Ones donor-funded program has provided small grants ranging from \$100 to \$500 for naturally landscaped projects throughout the United States. Youth participate directly in the planning, planting, and care of the native plant gardens.

Limitation: These funds are designated for native plants and seeds for outdoor learning areas that engage children, preschool to high school.

Deadline: October 15, 2020

More information: http://www.wildones.org/seeds-for-education/

The Texas Parks and Wildlife Department (TPWD) Grants and Assistance

Grantor: Texas Parks and Wildlife

Purpose: to support planning efforts that help cities increase access to high-quality parks within a 10-minute walk.

Eligibility: largest metroplex to the smallest rural community

Also provides an extensive database of grant opportunities for outdoor recreation, indoor recreation, small communities, outdoor outreach programs, and recreational trails. CO-OP grants

Recreational Trail Grants

Boating access grants

Landowner Incentive Program

Section 6 Grants

Education and Technical Assistance Programs

Sportfish Restoration Program

- Clean Vessel Act (CVA) Grants
- Local Parks Grants
- Target Range Grants
- Game Bird Habitat Management Grants
- Pastures for Upland Bird Program
- Pittman-Robertson Wildlife Research Grants
- Conservation License Plate Grant Program
- State Wildlife Grants
- Zebra / Quagga Mussel Research
- Vendor Invoice Template
- Texas Farm and Ranch Lands Conservation Program
- Deadlines: Different Grants range throughout the year
- More information: http://www.tpwd.state.tx.us/business/grants/

Water and Environmental Programs

Grantor: United States Department of Agriculture (USDA)

Purpose: This program provides financial assistance for drinking water, sanitary sewer, solid waste and storm drainage facilities in rural areas and cities and towns of 10,000 or less. Technical assistance and training is also available to assist rural communities with their water, wastewater, and solid waste problems.

Eligibility: Public bodies, non-profit organizations and recognized Indian Tribes

Funding limitations: Financial assistance is provided in various ways including direct or guaranteed loans, grants, technical assistance, research and educational materials. Different amounts of assistance exist depending on the project type and financial tool the participant is seeking.

Deadline: Rolling

 $More\ information: https://www.rd.usda.gov/programs-services/all-programs/\ water-environmental-programs$

Wetlands Reserve Program

Grantor: Natural Resources Conservation Service (NRCS)

Purpose: Provides technical and financial support to landowners with their wetland restoration efforts. The programs aims to offer landowners the opportunity to protect, restore, and enhance wetlands on their property.

Eligibility: Lands that are eligible under this program include: wetlands farmed under natural conditions; farmed wetlands; prior converted cropland, farmed wetland pasture; certain lands that have the potential to become a wetland as a result of flooding; rangeland, pasture, or forest production lands where the hydrology has been significantly degraded and can be restored; riparian areas which link protected wetlands; lands adjacent to protected wetlands that contribute significantly to wetland functions and values; and wetlands previously restored under a local, state, or federal Program that need long-term protection.

Funding limitations: For permanent easements, 100% of the easement value and 100% of the restoration costs will be funded. For 30-year easements, 75% of the easement value and up to 75% of the restoration costs are funded. For an agreement to restore wetlands without an easement, up to 75% of the restoration costs will be funded. A 30-year contract is available for tribal land and funding allocation is up to 75% of the restoration costs.

More information: http://www.nrcs.usda.gov/wps/portal/nrcs/main/national/ programs/easements/wetlands

10-Minute Walk Planning Grant and Technical Assistance

Grantor: National Recreation and Park Association with support from The JPB Foundation

Purpose: Provide grants and technical assistance to support planning efforts that help cities increase access to high-quality parks within a 10-minute walk. In the third round of grants 10 cities will receive \$40,000 to work alongside NRPA, The Trust for Public Land (TPL), and the Urban Land Institute (ULI) to develop their highest, best, and measurable commitment to the 10-Minute Walk Campaign.

Eligibility: The main applicant must be a local government agency that builds and/or operates parks (e.g., municipal park and recreation department, tribal recreation department, public works department that manages parks etc.) or affiliated 501c(3) non-profit organization. The Mayor of the city applying must be signed on to the 10-Minute Walk Campaign and provide a statement of support for this application. At least 2 partners (outside of parks and recreation) must partner with you on this project and provide signed statements of support.

More information: https://www.nrpa.org/our-work/partnerships/initiatives/10-minute-walk/grants-technical-assistance/

Housing

Capacity Building for Community Development and Affordable Housing Grants

Grantor: U.S. Department of Housing and Urban Development

Purpose: for intermediary organizations to assist HUD in providing technical assistance to community development corporations and community housing development organizations to carry out community development and affordable housing activities that benefit low-income families.

Eligibility: Community development financing institutions (CDFIs)

Limitations: \$49.4 million

Deadline: Rolling

More information: http://portal.hud.gov/hudportal/HUD?src=/hudprograms/ capacitybuilding

Choice Neighborhoods Implementation Program

Grantor: U.S. Department of Housing and Urban Development

Purpose: to revitalize severely distressed public and/or HUD-assisted multifamily housing in distressed neighborhoods into viable, mixed-income communities with access to well-functioning services, high quality educational programs, public transportation, and jobs.

Eligibility: \$110 million

Limitations: Public housing authorities (PHAs), local governments, nonprofits, tribal entities and for-profit developers that apply jointly with a public entity. Preferred Sustainability Applicants receive an additional two bonus points.

More Information: https://www.hud.gov/program_offices/public_indian_ housing/programs/ph/cn/grants

Choice Neighborhoods Initiative Planning Grant

Grantor: U.S. Department of Housing and Urban Development

Purpose: to revitalize severely distressed public and/or HUD-assisted multifamily housing in distressed neighborhoods into viable, mixed-income communities with access to well-functioning services, high quality educational programs, public transportation, and jobs.

Eligibility: Public housing authorities, local governments, non-profits, and for-profit developers that apply jointly with a public entity. Preferred Sustainability Applicants receive an additional two bonus points.

Limitations: \$ 5 million

Deadlines: Annual

More Information: https://www.hud.gov/program_offices/public_indian_ housing/programs/ph/cn/planninggrants

Community Development Block Grant (CDBG)

Grantor: U.S. Department of Housing and Urban Development (HUD).

Purpose: Provides communities with resources to address a wide range of unique community development needs. Assists urban, suburban and rural communities to improve housing and living conditions and expand economic opportunities for low- and moderate-income persons.

Eligibility: States and local governments.

Limitations: Apportioned to States and local governments by a formula

Deadline: Annually apportioned

More Information: http://portal.hud.gov/hudportal/HUD?src=/program_offices/comm_planning/communitydevelopment/programs

Community Development Block Grant Disaster Recovery (CDBG-DR)

Grantor: U.S. Department of Housing and Urban Development

Purpose: to help cities, counties, and States recover from Presidentially declared disasters, especially in low-income areas, subject to availability of supplemental appropriations. It serves to address job losses, impacts on tax revenues, and impact to business.

Eligibility: cities, counties and States.

Limitations: \$4.383 billion for Texas

Deadline: Rolling

More information: https://www.hudexchange.info/programs/cdbg-dr/

Community Development Block Grant (TxCDBG) Program for Rural Texas

Grantor: Texas Department of Agriculture

Purpose: develop viable communities by providing decent housing and suitable living environments, and expanding economic opportunities principally for persons of low- to moderate-income.

Eligibility: non-entitlement cities and counties whose populations are less than 50,000 and 200,000, respectively, and are not participating or designated as eligible to participate in the entitlement portion of the federal Community Development Block Grant Program.

- Limitations: Population 50,000 city and 200,000 county.
- Deadline: Annually Apportioned.

• More information: http://www.texasagriculture.gov/GrantsServices/RuralEconomicDevelopment/RuralCommunityDevelopmentBlockGrant(CDBG). aspx

Community Facilities Direct Loan & Grant Program

Grantor: U.S. Department of Agriculture

Purpose: assist in the development of essential community facilities in rural areas and towns.

Eligibility: public entities such as municipalities, counties, and special-purpose districts, as well as non-profit corporations and tribal governments. Towns of up to 20,000 in population.

Limitations: Development Financing, Construction

Deadline: Open

More information: https://www.rd.usda.gov/programs-services/community-facilities-direct-loan-grant-program

Community Development Block Grant Mitigation Funds

Grantor: Texas General Land Office

Purpose: These funds were allocated to Texas by the U.S. Department of Housing and Urban Development (HUD) for mitigation programs, projects, and planning in the areas affected by Hurricane Harvey as well as 2015 and 2016 Floods

Eligibility: Areas affected by Hurricane Harvey or other floods

Limitations:

Deadline: Rolling

More information: https://recovery.texas.gov/public-notices/index.html

Distressed Cities Technical Assistance

Grantor: HUD

Purpose: To build the administrative capacity of smaller distressed communities recently impacted by a natural disaster. The focus of this TA includes financial management, economic development, and disaster recovery planning.

Eligibility: Eligibility is three-fold Distressed Community: unemployment rate of 9% or more over the past 3 years; poverty rate of 20% or more among individuals not enrolled in higher education; population decline of 5% or more between the 2010 Decennial Census and the most recent ACS 5-year Estimates

Impacted by Natural Disaster: community in a county that experienced a Presidentially declared disaster from 2015 onward

Population Size: less than 40,000

More information: https://www.hudexchange.info/programs/distressed-cities/

Housing Preservation & Revitalization Demonstration Loans & Grants

Grantor: U.S. Department of Agriculture

Purpose: provide affordable multi-family rental housing

Eligibility: for very low-, low-, and moderate-income families; the elderly; and persons with disabilities.

Deadline: April 30, 2020

More Information: http://www.rd.usda.gov/programs-services/housing-preservation-revitalization-demonstration-loans-grants

Housing Preservation Grants (HPG)

Grantor: U.S. Department of Agriculture Rural Development

Purpose: provides grants to sponsoring organizations for the repair or rehabilitation of housing owned or occupied by low- and very-low-income rural citizens.

Eligibility: Most State and local governmental entities, nonprofit organizations, Federally Recognized Tribes. Individual homeowners are not eligible. Rural areas and towns with 20,000 or fewer people.

Limitations: USDA will award a total of \$15,888,420 in Housing Preservation Grant Program funding for the repair and rehabilitation of rural housing units.

Deadline: Rolling

More information: https://flh.fhwa.dot.gov/programs/erfo/

LEED for Cities and Communities Grant

Grantor: U.S. Green Building

Purpose: building smart cities and resilient communities, provide support to a cohort of local governments pursuing certification under the LEED for Cities and Communities rating system.

Eligibility: local governments

Limitations: \$25,000

Deadline: March 22, 2020

More Information: https://www.usgbc.org/articles/apply-leed-cities-and-communities-grant

Low Income Housing Tax Credit (4%)

Grantor: HUD

Purpose: Generate equity capital for the construction and rehabilitation of affordable rental housing.

Eligibility: Determined by state housing finance agency

If the projects involve the acquisition and substantial rehabilitation expenditures and are funded with Tax-Exempt Bonds only qualify for 4%.

Deadline: Rolling Application

More information: https://tdhca.state.tx.us/multifamily/housing-tax-credits-4pct/index.htm

Low Income Housing Tax Credit (9%)

Grantor: Department of the Treasury

Purpose: Generate equity capital for the construction and rehabilitation of affordable rental housing.

Eligibility: Determined by state housing finance agency

9% LIHTC are possible if the projects are not funded by federal Tax-Exempt Bonds, and meet the other basic qualifications of LIHTC.

Deadline: Rolling Application

More information: http://www.tdhca.state.tx.us/multifamily/housing-tax-credits-9pct/

Low-Income Housing Tax Credit (LIHTC)

Grantor: U.S. Treasury Department via the Internal Revenue Code

Purpose: directing private capital toward the development and preservation of affordable rental housing for low-income households.

Eligibility: Private for-profit and nonprofit developers. Tenants earning up to 60% of the area median family income (AMFI), which varies by area.

Deadline: Rolling

More information can be found at http://www.huduser.org/portal/datasets/ lihtc.html

Neighborhood Stabilization Program (NSP)

Grantor: U.S. Department of Housing and Urban Development

Purpose: to stabilize communities that have suffered from foreclosures and abandonment by providing funds to purchase and redevelop distressed residential properties.

Eligibility: States, territories and local governments

Limitations: Varies

More Information: https://www.hudexchange.info/programs/nsp/ Rural Community Development Initiative Grant

Grantor: U.S. Department of Agriculture, Rural Development

Purpose: RCDI grants are awarded to help non-profit housing and community development organizations, low-income rural communities and federally recognized tribes support housing, community facilities and community and economic development projects in rural areas.

Eligibility: Rural communities

Limitations: Improve housing, community facilities, and other development. Matching funds is a requirement to equal the amount of grant.

Deadline: Annually apportioned

 $More\ Information: https://www.rd.usda.gov/programs-services/rural-community-development-initiative-grants/tx$

SBA Disaster Loan Assistance (Home and Personal Property Loans)

Grantor: U.S. Small Business Administration

Purpose: If you are in a declared disaster area and have experienced damage to your home or personal property, you may be eligible for financial assistance from the SBA — even if you do not own a business. As a homeowner, renter and/or personal property owner, you may apply to the SBA for a loan to help you recover from a disaster.

Eligibility: Secondary homes or vacation properties are not eligible for these loans. However, qualified rental properties may be eligible for assistance under the SBA business disaster loan program.

Loan amount: Homeowners may apply for up to \$200,000 to replace or repair their primary residence. Renters and homeowners may borrow up to \$40,000 to replace or repair personal property — such as clothing, furniture, cars and appliances — damaged or destroyed in a disaster.

Deadline: Rolling

More information: https://disasterloan.sba.gov/ela/Information/HomePersonalPropertyLoans

Section 202 - Supportive Housing for the Elderly

Grantor: U.S. Department of Housing and Urban Development\

Purpose: Provide capital advances to finance the construction, rehabilitation or acquisition of properties that will serve as supportive housing for very low-income elderly persons.

Eligibility: Private nonprofit organizations and nonprofit consumer cooperatives

Limitations: \$371 million

More Information: http://www.reconnectingamerica.org/resource-center/federal-grant-opportunities/

The Multi-family (Rental Housing) Development Program

Grantor: provides funding to units of General Local Governments, Public Housing Authorities, nonprofits, and for-profit entities towards the new construction or rehabilitation of affordable multifamily rental developments.

Eligibility: Development funds are awarded on a first-come, first-served basis through an application process.

Deadline: Rolling

More information: http://www.tdhca.state.tx.us/multifamily/home/index.htm

The Multifamily Mortgage Revenue Bond Program

Grantor: Texas Bond Review Board and the Texas Department of Housing and Community Affairs (TDHCA)

Purpose: issues mortgage revenue bonds to finance loans

Eligibility: qualified nonprofit organizations and for-profit developers.

Limitations: developers financed through this program are subject to set-aside restrictions for low-income tenants and persons with special needs, tenant services, maximum rent limitations and other requirements.

Deadline: Rolling

More information: http://www.tdhca.state.tx.us/multifamily/bond/index.htm

The Public Housing Agency's Housing Choice Voucher program

Grantor: U.S. Department of Housing and Urban Development

Purpose: Allows a very low-income family to receive a housing voucher. The family must pay 30% of its monthly adjusted gross income for rent and utilities.

Eligibility: very low-income families.

Limitations: Housing Authorities may establish local preferences for selecting applicants from its waiting list.

Deadline: Rolling

 $More\ information: https://www.hud.gov/program_offices/public_indian_\ housing/programs/hcv/about/fact_sheet$

This page intentionally left blank.

